

Türk. entomol. derg., 2017, 41 (1): 43-52 DOI: http://dx.doi.org/10.16970/ted.28388

## Original article (Orijinal araştırma)

# Modeling the distribution of the Mediterranean fruit fly, *Ceratitis capitata* (Wiedemann, 1824) (Diptera, Tephritidae) in Turkey and its range expansion in Black Sea Region<sup>1</sup>

Akdeniz meyve sineği, *Ceratitis capitata* (Wiedemann, 1824) (Diptera, Tephritidae)' nin Türkiye'deki dağılımının modellenmesi ve yayılış alanında Karadeniz Bölgesi'ndeki genişleme

# Tayfun KAYA<sup>2</sup>Eren ADA<sup>3</sup>Kahraman İPEKDAL<sup>4\*</sup>

## Summary

Mediterranean fruit fly, *Ceratitis capitata* (Wiedemann, 1824) (Diptera, Tephritidae), an important fruit pest, is not expected to expand its range under current climatic conditions with an exception of the Black Sea coasts that was hypothesized to be suitable for *C. capitata* invasion. After finding a *C. capitata*-infested mandarin in western Black Sea Region of Turkey, we tested this hypothesis. We first used ecological niche modeling approach to determine suitable places for *C. capitata* survival in Turkey; and then visited eastern Black Sea region of Turkey where the model predicted to be suitable. For the model, we collected fruit samples from 49 localities in southern and western Turkey, where *C. capitata* presence has already been known, and one locality from northern Turkey, where its presence has not been known, in November 2014 and 2015 and transferred them to laboratory to observe adult emergence. *Ceratitis capitata* adults emerged from 44 localities. These localities were used as the presence data for the model. After obtaining the model results, we visited eastern Black Sea Region, and collected fruit samples from 11 different localities, and transferred them to laboratory to observe adult emergence. In total, 49 *C. capitata* adults emerged. Thus, presence of *C. capitata* was shown in the eastern Black Sea for the first time. The model also predicted that suitable areas in the Black Sea basin for *C. capitata* survival tend to expand in future.

Keywords: Mediterranean fruit fly, Ceratitis capitata, ecological niche modeling, Eastern Black Sea, range expansion

# Özet

Önemli bir meyve zararlısı olan Akdeniz meyve sineği, *Ceratitis capitata* (Wiedemann, 1824) (Diptera, Tephritidae)'nın yayılış alanını mevcut iklimsel koşullar altında genişletmeyeceği düşünülmekte; ancak, *C. capitata* istilası için uygun görünen Karadeniz kıyılarının bu genellemenin dışında olduğu varsayılmaktadır. Batı Karadeniz Bölgesi'nde *C. capitata* ile enfekte olmuş bir mandalina bulunduktan sonra bu varsayım sınanmıştır. Öncelikle Türkiye'de *C. capitata*'nın yaşamasına uygun olan alanların tespiti için ekolojik niş modellemesi yaklaşımı kullanılmış, daha sonra da modelin uygun olarak tahmin ettiği Doğu Karadeniz Bölgesi'nde arazi çalışmaları yapılmıştır. Modelleme için *C. capitata*'nın varlığı bilinen Akdeniz ve Ege Bölgesi'nden 49 noktadan ve *C. capitata*'nın varlığı bilinmeyen Karadeniz Bölgesi'nden bir noktadan 2014 ve 2015 yılları Kasım ayında meyve örneği toplanmış ve laboratuvara getirilerek ergin çıkışları izlenmiştir. Toplamda 44 farklı yöreden ergin *C. capitata* elde edilmiştir. Bu noktalar model için veri olarak kullanılmıştır. Modelleme sonuçlarına göre Karadeniz Bölgesi'nde arazi çalışmaları gerçekleştirilmiştir. Meyve örnekleri 11 noktadan toplanarak laboratuvara getirilmiş ve ergin çıkışları izlenmiştir. Bu örneklerden toplam 49 ergin *C. capitata* çıkmıştır. Böylece Doğu Karadeniz'de Akdeniz meyve sineğinin ilk kez varlığı gösterilmiştir. Model ayrıca gelecekte Karadeniz havzasında *C. capitata* için uygun olan alanların oluşacağını da göstermektedir.

Anahtar sözcükler: Akdeniz meyve sineği, Ceratitis capitata, ekolojik niş modellemesi, Doğu Karadeniz, yayılış alanı genişlemesi

<sup>&</sup>lt;sup>1</sup> This study was supported by TÜBİTAK - KBAG (Project No: 114Z667).

 <sup>&</sup>lt;sup>2</sup> Ahi Evran University, Faculty of Engineering and Architecture, Department of Environmental Engineering, Bağbaşı Campus, 40100
Kırsehir, Turkey

<sup>&</sup>lt;sup>3</sup> Hacettepe University, Faculty of Science Department of Biology, Beytepe, 06800 Ankara, Turkey

<sup>&</sup>lt;sup>4</sup> Ahi Evran University, Faculty of Science and Literature, Department of Biology, Bağbaşı Campus, 40100 Kırsehir, Turkey

<sup>\*</sup> Corresponding author (Sorumlu yazar) e-mail: kipekdal@gmail.com Received (Alınış): 18.05.2016 Accepted (Kabul ediliş): 07.12.2016 Published Online (Çevrimiçi Yayın Tarihi): 15.03.2017

## Introduction

Mediterranean fruit fly, *Ceratitis capitata* (Wiedemann, 1824) (Diptera: Tephritidae), is a cosmopolitan species distributed in the Middle East, southern Europe, Africa, South America and Australia (Liquido et al., 1990; Bergsten et al., 1999; USDA, 2003; Bayrak & Hayat, 2012). Its host range consists more than 400 plant species, including several economically valuable fruits. This fact along with its capacity for long-distance flight makes *C. capitata* one of the most important fruit pests in many countries worldwide (Liquido et al., 1990; Harris & Olalquiaga, 1991; Bergsten et al., 1999; Israely et al., 2005; Meats & Smallridge, 2007).

*Ceratitis capitata* adult females generally prefer mature fruit with thin skin for oviposition. Citrus fruits except lemon, kiwi and persimmon are among the highly effected hosts of *C. capitata*. Banana, eggplant, grape, tomato, papaya, and pepper are among its other important hosts with relatively high damage. However, *C. capitata* was also found to attack cacti, cucumber and zucchini in the laboratory and almond, bean and pineapple in the field, but the economic level of damage in these hosts is unknown (Elekçioğlu, 2013; UF-IFAS, 2016). Economically important plants that have been reported being attacked in Turkey by *C. capitata* are citrus except apple, avocado, fig, lemon, peach, persimmon, pomegranate, and quince (Elekçioğlu, 2009, 2013).

Damage caused by *C. capitata* occurs immediately after eggs are laid in fruit or soft tissues of the host plant, and emerging larvae start feeding. Moreover, saprophytic bacteria transmitted during oviposition cause fruit to decay (Bergsten et al., 1999). Bacterial activity leads to color deterioration in fruit which starts from the point of oviposition and expands to the entire fruit over time; and eventually the fruit turns yellow and falls off earlier (Elekçioğlu, 2013). *Ceratitis capitata* has been included in the EPPO A2 guarantine list (EPPO, 1981) because of the damage it causes to fruit.

Turkey is a major fruit-producing country (e.g. annual production of citrus, peach, pomegranate, and fig is about 3,976, 650, 450 and 300 kt, respectively) (TUIK, 2016). *Ceratitis capitata* is one of the most important insect pests of fruit in Turkey (Hendrichs et al., 1995; Elekçioğlu, 2009). Due to its quarantine status, it can also cause issues in fruit export (Elekçioğlu, 2009).

According to the Turkish Ministry of Agriculture, *C. capitata* is mainly present along the southern and western coast areas of Turkey (Kaya, 2013 and references cited therein). EPPO (2015) claims that considering seasonal and geographic conditions that *C. capitata* needs to survive, it has reached the limits of its possible range, and expansion of its range is not expected with an exception of the Black Sea basin. Thus, the potential invasion of the Black Sea basin by *C. capitata* rests as a hypothesis to test. A recent article in local newspapers reported that *C. capitata* was present in Samsun (central Black Sea Region), therefore this hypothesis needs to be seriously considered. In a previous field trip to Bartın in the western Black Sea Region of Turkey in 2015, we found *C. capitata* larvae in mandarin which further strengthened the need to test this hypothesis.

Ecological niche modeling (ENM) is widely used to predict the potential geographic distribution of species using presence data and environmental variables (Guisan & Thuiller, 2005). Based on the assumptions of species–climate equilibrium and stability of ecological niches through time (Nogués-Bravo, 2009), ENM can also be used to predict past or future geographic distribution of species (Peterson et al., 2002; Hijmans & Graham, 2006; Waltari et al., 2007; Waltari & Guralnick, 2009; Gür, 2013). These projections can be useful in planning conservation and pest management programs (Sen et al., 2016).

In this study, we tested the hypothesis described above through a region wide survey. For this purpose, (1) we determined localities where *C. capitata* can survive in Turkey by modeling its ecological niches, and (2) we conducted field work along the Black Sea coastal line in Turkey. We also built ENM-based future distribution maps which can be useful in planning pest management strategies.

#### **Materials and Methods**

To use as the species presence data, we collected fruit samples from 49 localities in southern and western Turkey where the occurrence of *C. capitata* was already known and from one locality (Bartin) in the Black Sea Region where no presence data has been reported before this study (Table 1, Figure 1). Collection of fruit samples were carried out in November 2014 and 2015.

	Coordinates / Altitude (m)	Locality	Host Fruit	
1	39° 31' N, 26° 30' E / 5	Behram, Çanakkale	mandarin	
2	39° 34' N, 27° 00' E / 9	Edremit, Balıkesir	mandarin	
3	39° 12' N, 26° 47' E / 10	Altınova, Balıkesir	orange	
4	39° 05' N, 26° 54' E / 20	Dikili, İzmir	mandarin	
5	38° 51' N, 27° 02' E / 10	Yenişakran, İzmir	mandarin	
6	38° 37' N, 27° 08' E / 23	Emiralem, İzmir	mandarin	
7	38° 27' N, 27° 14' E / 63	Bornova, İzmir	mandarin	
8	38° 09' N, 27° 22' E / 32	Torbalı, İzmir	mandarin	
9	38° 14' N, 27° 58' E / 138	Ödemiş, İzmir	mandarin, orange	
10	37° 57' N, 27° 23' E / 17	Selçuk, İzmir	mandarin	
11	37° 48' N, 28° 27' E / 200	Aydın	mandarin	
12	37° 43' N, 27° 17' E / 62	Kuşadası, Aydın	mandarin, orange	
13	37° 48' N, 27° 17' E / 26	Kuşadası-Söke, Aydın	mandarin	
14	37° 54' N, 28° 19' E / 75	Nazilli, Aydın	mandarin	
15	37° 46' N, 27° 37' E / 28	Söke-Koçarlı, Aydın	mandarin	
16	37° 41' N, 27° 59' E / 70	Çine, Aydın	mandarin	
17	37° 34' N, 27° 49' E / 85	Karpuzlu, Aydın	mandarin	
18	37° 20' N, 27° 47' E / 15	Milas, Muğla	mandarin	
19	37° 19' N, 27° 46' E / 78	Milas, Muğla	mandarin, orange	
20	37° 03' N, 28° 21' E / 10	Marmaris, Muğla	mandarin	
21	36° 58' N, 28° 41' E / 28	Köyceğiz, Muğla	mandarin	
22	37° 00' N, 28° 30' E / 83	Marmaris-Köyceğiz, Muğla	mandarin, orange	
23	36° 47' N, 28° 50' E / 2	Muğla-Fethiye, Muğla	orange	
24	36° 38' N, 29° 18' E / 177	Fethiye, Muğla	mandarin, orange	
25	36° 19' N, 29° 19' E / 6	Kınık, Antalya	mandarin, orange	
26	36° 12' N, 29° 38' E / 2	Kaş, Antalya orange		
27	36° 14' N, 30° 01' E / 10	Demre, Antalya	mandarin, orange	
28	36° 19' N, 30° 11' E / 2	Finike, Antalya	mandarin, orange	
29	36° 21' N, 30° 17' E / 3	Kumluca, Antalya	mandarin, orange	
30	36° 24' N, 30° 28' E / 5	Çıralı, Antalya	fig	
31	36° 35' N, 30° 32' E / 22	Kemer, Antalya	mandarin	
32	36° 59' N, 30° 36' E / 292	Döşemealtı, Antalya	mandarin	

Table 1. Ceratitis capitata (Wiedemann, 1824) presence data collected in Turkey to use in ecological niche modeling

Modeling the distribution of the Mediterranean fruit fly, *Ceratitis capitata* (Wiedemann, 1824) (Diptera, Tephritidae) in Turkey and its range expansion in Black Sea Region

Table 1. (	Continued)
------------	------------

	Coordinates / Altitude (m)	Locality	Host Fruit
33	36° 49' N, 31° 22' E / 60	Manavgat, Antalya mandarin	
34	36° 33' N, 32° 03' E / 20	Alanya, Antalya	mandarin
35	36° 09' N, 33° 40' E / 10	Silifke, Mersin	fig
36	36° 33' N, 34° 09' E / 505	Çamlıgöz, Mersin	fig, mandarin, orange
37	36° 37' N, 34° 20' E / 2	Alata, Mersin	fig, mandarin, orange
38	36° 51' N, 34° 34' E / 281	Aslanköy, Mersin	fig, mandarin, orange
39	36° 52' N, 34° 35' E / 281	Bulluklu, Mersin	mandarin
40	36° 54' N, 34° 49' E / 93	Bağlarbaşı, Mersin	fig, mandarin, orange
41	36° 55' N, 34° 54' E / 14	Tarsus, Mersin	fig, mandarin, orange
42	36° 59' N, 35° 02' E / 39	Yenice, Mersin	fig, mandarin, orange
43	37° 00' N, 35° 20' E / 33	Adana	mandarin, orange
44	36° 55' N, 35° 20' E / 21	Havutlu, Adana	mandarin, orange
45	36° 50' N, 36° 11' E / 29	Dörtyol-Erzin, Hatay mandarin, orange	
46	36° 35' N, 36° 10' E / 8	İskenderun, Hatay fig, mandarin, orange	
47	36° 12' N, 36° 07' E / 131	Çekmece, Hatay	fig, mandarin, orange
48	36° 07' N, 36° 00' E / 85	Mızraklı, Hatay	fig, mandarin, orange
49	36° 06' N, 35° 56' E / 17	Samandağ, Hatay	fig, mandarin, orange
50	41° 38' N, 32° 12' E / 249	Güzelcehisar, Bartın	mandarin

Fruit samples were collected either directly from trees or among the fallen fruit on the ground around the trees visited. Samples were transferred to the laboratory in 750ml glass jars with covers having a net with a mesh size 0.5mm fixed on a ventilation hole with a diameter of 2.5mm. In the laboratory, fruit samples were transferred separately to 1.5 I plastic pupation boxes with covers having a net with a mesh size 0.5mm fixed on a ventilation hole with a diameter of 50mm. The fruit samples were placed on sterilized sand poured in the pupation box to the height of 20mm. These boxes were checked daily for 20d in order to observe larvae jumping out of the decaying fruit to pupate in the sand. After 20d, pupae in the sand were collected using a sieve and transferred to Petri dishes for rearing. Adult emergence from the pupae were checked and recorded daily. Emerging adults were identified under a dissection microscope. Only the localities from infested fruit were collected were used as presence data for the ENM.

We mostly collected presence data from the western and southern Turkey. In order to correct this sampling bias, a Gaussian kernel density of presence records was created by a sampling bias distance of two decimal degree (Elith et al., 2010; Fourcade et al., 2014).

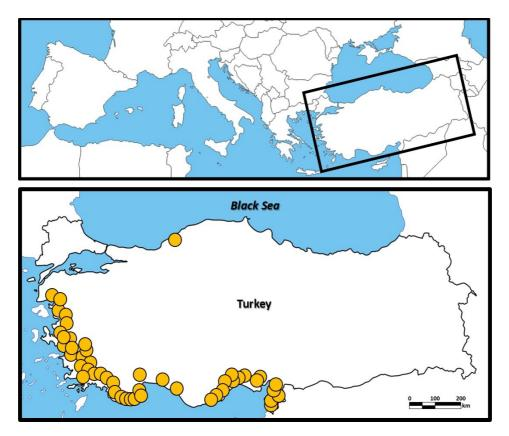


Figure 1. Distribution of the presence data for the Mediterranean fruit fly in Turkey used in ecological niche modeling.

Current (1950 to 2000) and projected future (2050 and 2070) bioclimatic variables (BIO1-19) were downloaded from the WorldClim database (Hijmans et al., 2005) at a resolution of 2.5 arc min. The 2050 bioclimatic data was the average for 2041 to 2060 and the 2070 data was the average for 2061 to 2080. Both future bioclimatic variables are based on the CCSM4 general circulation model simulation (see Coupled Model Intercomparison Project Phase 5; cmip-pcmdi.llnl.gov/cmip5). Future bioclimatic variables are available in four different representative concentration pathways (RCPs) at WorldClim which are rcp26, rcp45, rcp60 and rcp85 (Moss et al., 2008). In this study, we used bioclimatic variables that were adopted by rcp60 scenario only. The variables were masked by following coordinates: 34° to 43° N and 24° to 47° E. All of 19 bioclimatic variables were used for modeling.

To predict the potential distribution of *C. capitata* in Turkey under current and projected future bioclimatic conditions, we used the maximum entropy machine learning algorithm in the software MAXENT 3.3.3k (Phillips et al., 2006). All GIS operations were conducted using the software SDMtoolbox 1.1c (Brown, 2014) implemented in the ArcGIS version 10.2.2. MAXENT was run with default settings. Modeling was performed with ten-fold cross-validation runs. 80% of the presence records were used to train the modeling and 20% were used to test it for each run. For future projections, the modeling was repeated for the 2050 and 2070 data sets separately.

The area under curve (AUC) was used to evaluate the model performance (Fielding & Bell, 1997). An AUC > 0.5 indicates that the model performs better than a random prediction (i.e. AUC  $\ge$  0.9 = very good, 0.9 > AUC  $\ge$  0.8 = good, and AUC < 0.8 = poor) (Gassó et al., 2012). The model outputs were generated in logistic format. After obtaining the results from the ENM study described above, we visited the localities along the Black Sea coastal line where the model expected relatively higher probability of *C. capitata* occurrence. We collected fruit samples from 11 localities in November 2014 and 2015, and transferred them to laboratory (Table 2, Figure 2). Details related to field and laboratory procedures were as described above.

	Coordinates / Altitude (m)	Locality	Host Fruit
1	41° 14' N, 36° 15' E / 200	İlkadım, Samsun	apple, mandarin, medlar, pear, pomegranate
2	41° 12' N, 36° 57' E / 9	Terme, Samsun	apple, pear, persimmon, quince
3	41° 03' N, 37° 28' E / 15	Fatsa, Ordu	apple, orange, persimmon
4	41° 03' N, 37° 46' E / 10	Perşembe, Ordu	apple , mandarin, pear, persimmon
5	41° 01' N, 38° 56' E / 200	Görele, Giresun	mandarin
6	40° 56' N, 38° 42' E /13	Espiye, Giresun	apple, medlar, persimmon
7	40° 56' N, 38° 14' E / 10	Bulancak, Giresun	apple, mandarin, persimmon
8	41° 02' N, 39° 13' E / 40	Beşikdüzü, Trabzon	apple
9	41° 01' N, 29° 33' E / 55	Akçaabat, Trabzon	mandarin
10	41° 10' N, 40° 53' E / 28	Pazar, Rize	mandarin
11	41° 04' N, 41° 01' E / 350	Çamlıhemşin, Rize	fig, mandarin

Table 2. Fruit sampling localities visited to search Ceratitis capitata (Wiedemann, 1824) presence along the Black Sea Region of Turkey

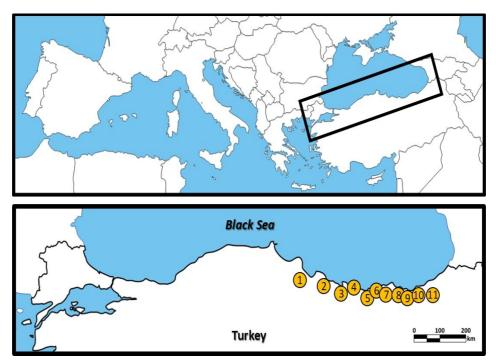


Figure 2. Localities visited to collect fruit samples to search *Ceratitis capitata* (Wiedemann, 1824) presence along the Black Sea Region of Turkey.

#### **Results and Discussion**

In total, more than 500 adults emerged from the fruit collected from 50 different sites. The ENM performed better than a random prediction (AUC > 0.5). The average test AUC for the replicate runs was 0.957, and the standard deviation was 0.054. These results indicate that performance of the model was very good (Gassó et al., 2012). The prediction of current bioclimatic conditions largely matched the known geographic distribution of *C. capitata* which is very near to equilibrium with climate and inhabits coastal areas of Turkey. The percentage contribution suggested that 'mean temperature of coldest quarter' (BIO11) (45%), 'precipitation of coldest quarter' (BIO19) (32.6%), and 'precipitation of driest quarter' (BIO17) (6.5%) were the most significant bioclimatic variables in predicting the present potential distribution of *C. capitata*.

According to our model, *C. capitata* is potentially present along the Black Sea coast, particularly in the eastern part (Figure 3a). Additionally, the potential distribution of *C. capitata* under projected future bioclimatic conditions tends to expand as a response to future climatic change (Figure 3b, c).

From 136 of 170 (80%) fruit samples collected from the localities where the model predicted a relatively higher probability of *C. capitata* occurrence (Eastern Black Sea Region, Figure 2), a total of 49 adult *C. capitata* emerged from pupae. Localities where *C. capitata* adults emerged were in Samsun, Ordu and Trabzon (localities 1, 2, 3, 4, 8 and 9, Table 2, Figure 2). Thus, in parallel to the predictions of the ENM and for the first time, we demonstrated that *C. capitata* has invaded the Black Sea Region of Turkey.

The number of generations produced by the pest is 4-5 in the Aegean Region and 7-8 in the Mediterranean Region, and oviposition ceases when the temperature drops below 17°C (Bergsten et al., 1999; USDA, 2003; BKU, 2016; UF-IFAS, 2016). The minimum and optimum temperatures for larval emergence are 11 and 25°C, respectively. The minimum and maximum temperatures for the pupal stage are 9.7 and 35°C, respectively, whereas the optimum temperature is between 22 and 30°C (Shoukry & Hafez, 1979; Bergsten et al., 1999; USDA, 2003). Development of egg, larva and pupa stages slows down or ceases below 10°C (Bergsten et al., 1999; USDA, 2003; BKU, 2016). Thus, temperature is one of the most significant limiting factors and our results suggested the same. This is not a surprising result for insect species in general because their metabolic rates are directly tied to environmental temperature (Taylor, 1981; Pedigo & Rice, 2009; O'Connor et al., 2011).

Additionally, our model suggested that the precipitation can be responsible of the current distribution pattern of *C. capitata*. This result can be explained by the high correlation between temperature and precipitation in the Mediterranean (Tanarhte et al., 2012).

We visited the localities in the eastern Black Sea Region that were expected to be invaded by the Mediterranean fruit fly according to the ENM and we found the pest in these localities. To the best of our knowledge, this study is the first attempt to predict current and future distribution of *C. capitata* in Turkey. We cannot conclude that the model used was adequate to predict the exact distribution of the pest in Turkey; however, it successfully predicted its distribution in eastern Black Sea Region. Wider sampling is needed to test total success of the model.

This study is a first record of *C. capitata* range expansion through northern Turkey. We did not conduct any study to detect the size of the populations or the damage ratio in the region, but we found that *C. capitata* is widely established in the Black Sea Region, which suggests that invasion is not recent. Dispersal speed of *C. capitata* is reported to be 20 km/yr (Harris & Olalquiaga, 1991; Israely et al., 2005; Meats & Smallridge, 2007). Therefore, if this has not already happened, *C. capitata* is likely to spread to other countries in the eastern Black Sea basin in the near future.

Modeling the distribution of the Mediterranean fruit fly, *Ceratitis capitata* (Wiedemann, 1824) (Diptera, Tephritidae) in Turkey and its range expansion in Black Sea Region

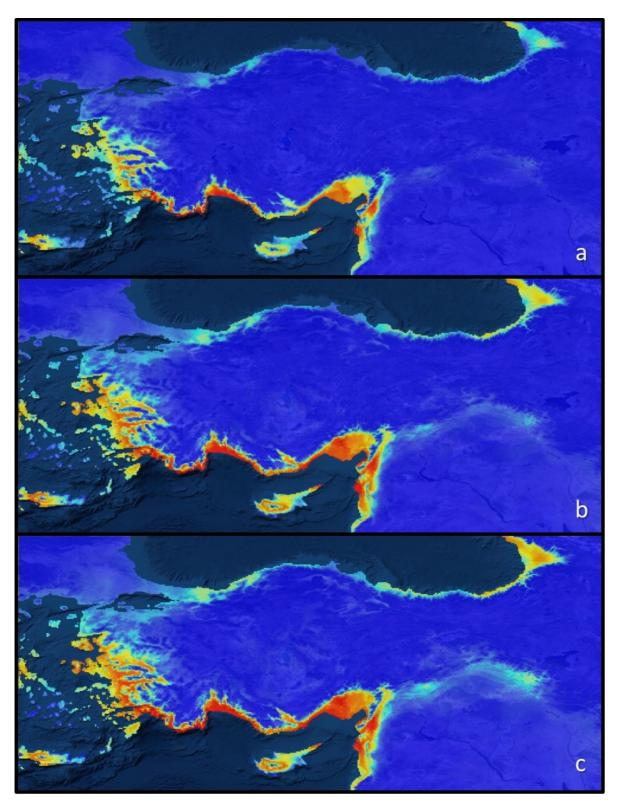


Figure 3. Distribution of *Ceratitis capitata* (Wiedemann, 1824) in (a) present day, (b) 2050, (c) 2070 according to the ecological niche model used. Warmer colors indicate areas of relatively higher suitability.

#### References

Bayrak, N. & R. Hayat, 2012. Türkiye'nin Tephritidae (Diptera) türleri. Türk Bilimsel Derlemeler Dergisi, 5 (2): 49-55.

- Bergsten, D., D. Lance & M. Stefan, 1999. Mediterranean fruit flies and their management in the USA. The Royal Society of Chemistry, 10: 207-212.
- BKU (T.C. Gıda Tarım ve Hayvancılık Bakanlığı, Bitki Koruma Ürünleri Daire Başkanlığı), 2016. Akdeniz meyve sineği (*Ceratitis capitata*). (Web page: https://bku.tarim.gov.tr/Zararli/Details/1059) (Date accessed: February 2016).
- Brown, J. L., 2014. SDMtoolbox: a python-based GIS toolkit for landscape genetic, biogeographic and species distribution model analyses. Methods in Ecology and Evolution, 5 (7): 694-700.
- Elekçioğlu, N. Z., 2009. Akdeniz Meyvesineği. Biyoloji Bilimleri Araştırma Dergisi, 2 (1): 61-65.
- Elekçioğlu, N. Z., 2013. Fruit flies of economic importance in Turkey, with special reference to Mediterranean fruit fly, *Ceratitis capitata* (Wied.). Türk Bilimsel Derlemeler Dergisi, 6 (2): 33-37.
- Elith, J., M. Kearney & S. J. Phillips, 2010. The art of modelling range-shifting species. Methods in Ecology and Evolution, 1: 330-342.
- EPPO (European Plant Protection Organization), 1981. Data sheets on quarantine organisms, No. 105, *Ceratitis capitata*. Bulletin OEPP/EPPO Bulletin, 11 (1): 1-7.
- EPPO (European Plant Protection Organization), 2015. EPPO A2 list of pests recommended for regulation as quarantine pests. (Web page: http://www.eppo.int/QUARANTINE/listA2.htm) (Date accessed: February 2016).
- Fielding, A. H. & J. F. Bell, 1997. A review of methods for the assessment of prediction errors in conservation presence/absence models. Environmental Conservation, 24: 38-49.
- Fourcade, Y., J. O. Engler, D. Rodder & J. Secondi, 2014. Mapping species distributions with MaxEnt using a geographically biased sample of presence data: a performance assessment of methods for correcting sampling bias. PLoS ONE, 9 (5): e97122.
- Gassó, N., W. Thuiller, J. Pino & M. Vilà, 2012. Potential distribution range of invasive plant species in Spain. NeoBiota, 12: 25-40.
- Guisan, A. & W. Thuiller, 2005. Predicting species distribution: offering more than simple habitat models. Ecology Letters, 8: 993-1009.
- Gür, H., 2013. The effects of the Late Quaternary glacial–interglacial cycles on Anatolian ground squirrels: range expansion during the glacial periods? Biological Journal of the Linnean Society, 109: 19-32.
- Harris, E. J. & G. Olalquiaga, 1991. Occurrence and distribution patterns of the Mediterranean fruit fly in desert areas in Chile and Peru. Environmental Entomology, 20: 174-178.
- Hendrichs, J., G. Franz & P. Rendon, 1995. Increased effectiveness and applicability of the sterile insect technique through male-only releases for control of Mediterranean fruit flies during fruiting seasons. Journal of Applied Entomology, 119: 371-377.
- Hijmans, R. J. & C. H. Graham, 2006. The ability of climate envelope models to predict the effect of climate change on species distributions. Global Change Biology, 12: 2272-2281.
- Hijmans, R. J., S. E. Cameron, J. L. Parra, P. G. Jones & A. Jarvis, 2005. Very high resolution interpolated climate surfaces for global land areas. International Journal of Climatology, 25: 1965-1978.
- Israely, N., Y. Ziv & R. Calun, 2005. Metapopulation spatial-temporal distribution patterns of Mediterranean fruit fly (Diptera: Tephritidae) in a patchy environment. Annals of the Entomological Society of America – BioOne, 98 (3): 302-308.
- Liquido, N. J., R. T. Cunningham & S. Nakagawa, 1990. Host plants of Mediterranean fruit fly (Diptera: Tephritidae) on the Island of Hawaii (1949-1985 survey). Journal of Economic Entomology, 83: 1863-1878.
- Meats, A. & C. J. Smallridge, 2007. Short- and long-range dispersal of medfly, *Ceratitis capitata* (Dipt., Tephritidae), and its invasive potential. Journal of Applied Entomology, 131 (8): 518-523.
- Moss, R. H., M. Babiker, S. Brinkman, E. Calvo, T. Carter, J. A. Edmonds & M. Zurek, 2008. Towards New Scenarios for Analysis of Emissions, Climate Change, Impacts, and Response Strategies. United States, IPCC Expert Meeting Report. Intergovernmental Panel on Climate Change, Geneva, Switzerland, 34 pp.

- Nogués-Bravo, D., 2009. Predicting the past distribution of species climatic niches. Global Ecology and Biogeography, 18: 521-531.
- O'Connor, M. I., B. Gilbert & C. J. Brown, 2011. Theoretical predictions for how temperature affects the dynamics of interacting herbivores and plants. The American Naturalist, 178: 626-638.

Pedigo, L. P. & M. E. Rice, 2009. Entomology and Pest Management. Macmillan Publishing Company, 784 pp.

- Peterson, A. T., M. A. Ortega-Huerta, J. Bartley, V. SánchezCordero, J. Soberón, R. H. Buddemeier & D. R. B. Stockwell, 2002. Future projections for Mexican faunas under global climate change scenarios. Nature, 416: 626-629.
- Phillips, S. J., R. P. Anderson & R. E. Schapire, 2006. Maximum entropy modeling of species geographic distributions. Ecological Modelling, 190: 231-259.
- Sen, S., K. N. Shivaprakash, N. A. Aravind, G. Ravikanth & S. Dayanandan, 2016. Ecological niche modeling for conservation planning of an endemic snail in the verge of becoming a pest in cardamom plantations in the Western Ghats biodiversity hotspot. Ecology and Evolution, 6 (18): 6510-6523.
- Shoukry, A. & M. Hafez, 1979. Studies on the biology of the Mediterranean fruit fly *Ceratitis capitata*. Entomologia Experimentalis et Applicata, 261: 33-39.
- Tanarhte, M., P. Hadjinicolaou & J. Lelieveld, 2012. Intercomparison of temperature and precipitation data sets based on observations in the Mediterranean and the Middle East. Journal of Geophysical Research, 117: D12102.
- Taylor, F., 1981. Ecology and evolution of physiological time in insects. American Naturalist, 117: 1-23.
- TUİK (Türkiye İstatistik Kurumu), 2016. Bitkisel Üretim İstatistikleri, (Web page: http://www.tuik.gov.tr/PreTablo.do?alt\_id=1001) (Date accessed: February 2016).
- UF-IFAS (University of Florida, Institute of Food and Agricultural Sciences), 2016. Mediterranean fruit fly. (Web page: http://entnemdept.ifas.ufl.edu/creatures/fruit/mediterranean\_fruit\_fly.htm (Date accessed: February 2016).
- USDA (U.S. Department of Agriculture, Animal and Plant Health Inspection Service), 2003. Mediterranean fruit fly action plan. Plant Protection and Quarantine, Version 12/2003-02.
- Waltari, E. & R. P. Guralnick, 2009. Ecological niche modelling of montane mammals in the Great Basin, North America: examining past and present connectivity of species across basins and ranges. Journal of Biogeography, 36: 148-161.
- Waltari, E., S. Perkins, R. Hijmans, A. T. Peterson, Á. Nyári & R. P. Guralnick, 2007. Locating Pleistocene refugia: Comparing phylogeographic and ecological niche model predictions. PLoS ONE, 2 (7): e563.