INTERREGIONAL CONTACTS AROUND THE AEGEAN DURING THE EARLY BRONZE AGE: NEW EVIDENCE FROM THE İZMİR REGION

Vasıf Şahoğlu

Özet

İzmir Bölgesi Kazı ve Araştırmalar Projesi (IRERP) çerçevesinde 1992 yılından bu yana gerçekleştirilen çalışmalar sırasında, Liman Tepe, Bakla Tepe, Çeşme — Bağlararası, Kocabaştepe ve Panaztepe gibi önemli prehistorik merkezlerde kazılar gerçekleştirilmiş ve Batı Anadolu'nun özellikle bronz çağları hakkında daha önceleri bilinmeyen çok önemli sonuçlara ulaşılmıştır. Ege'de özellikle deniz ticaretinin geliştiği ve bununla bağlantlı olarak önemli liman kentlerinin oluşmaya başladığı Erken Tunç Çağı, özellikle maden ve obsidiyen gibi hammaddelerin ticareti üzerine kurulan ticaret ağlarının da oluşmaya başladığı bir dönemdir. Kara yoluyla yapılan ticaretin denizle bütünleştirilerek daha geniş bir coğrafyaya yayılmasında önemli bir rol üstlenen İzmir Bölgesi, sahip olduğu stratejik konumu sayesinde diğer dönemlerde olduğu gibi Erken Tunç Çağı'nda da anahtar rolü üstlenmiştir. İzmir Bölgesi, Liman Tepe gibi bir liman kenti ve Bakla Tepe gibi kara ticaret yolu üzerinde stratejik bir konumda olan merkezler sayesinde İç Anadolu'dan Kiklad Adları ve Kıta Yunanistan'a kadar çok geniş bir bölge ile direk veya dolaylı yollarla kültürel ve ticari ilişkiler içerisine girerek özellikle Erken Tunç Çağı'nda Anadolu'dan Ege denizine açılan önemli bir köprü görevi görmüştür.

Due to the scarcity of prehistoric research that has been carried out in coastal Western Anatolia, our knowledge of the region's prehistory has remained scanty for years. Troy, with its important geographical location in coastal northwestern Anatolia and its research history spanning more than a century, has become a key site for Western Anatolian prehistoric research. investigations were largely unsystematic or short term and have remained largely unpublished. As these investigations have failed to provide reliable or significant contributions to our knowledge of the Western Anatolian coastal region, the Troad remained the focus of interest and was

treated as the main source for the Aegean relations of Western Anatolia.

Recent work, however, conducted by the Izmir Region Excavations and Research Project (IRERP) under the direction of Prof. Dr. Hayat Erkanal, has started to provide a completely different view of the prehistoric periods of coastal Western Anatolia south of Troy.

As a result of the archaeological investigations carried out since the beginning of the 1990's at the three IRERP sites, all located around the gulf of Izmir - namely Panaztepe, Bakla Tepe and Liman Tepe - we now have important data about the nature of

the region's cultural developments and its contacts with adjacent areas from the Neolithic Period until the end of the Late Bronze Age¹ (Map).

This paper will present some preliminary observations on the Early Bronze Age maritime contacts of the Izmir region with the rest of the Aegean, in the light of new data, especially from Liman Tepe.

Liman Tepe was inhabited from the Neolithic period until the end of the Late Bronze Age and continued into the Classical period as when it was known as Clazomenai. The excavations at the site have provided us with important data, especially about the character of the Early Bronze Age settlement.

As a result of the excavations carried out so far, we now know that there was a fortified settlement at the beginning of the Early Bronze Age² which was then transformed, in the Early Bronze Age II, into a fortified citadel with a surrounding lower-town³ (Fig. 1).

The Early Bronze Age II settlement at Liman Tepe is surrounded by a massive fortification wall. This includes a ca. 25m wide horse-shoe shaped bastion⁴ (Fig. 1a) resembling those of Lerna⁵, Syros-Kastri⁶,

Naxos-Panormos⁷, Aegina⁸ and Palamari-Skyros⁹ but is larger in size and has differences in terms of its construction technique¹⁰. Recent investigations carried out under water have shown that the fortification system probably continues here as well, forming an oval shaped citadel (Fig. 1). The part of the fortification system which is now submerged also possesses bastions smaller than that which has already been excavated (Fig. 1b-c). The north-western of the fortification projects approximately 100 m under water, forming a pier (Fig. 1d), with a smaller breakwater attached to it from the southwest¹¹ (Fig. 1e). This arrangement creates favourable harbour conditions at the north-western edge of the town. The prehistoric topography and the plan of the fortification system suggest that this area might indeed have been used as a harbour (Fig. 1).

A building complex within the citadel of Liman Tepe seems to be the focus of the settlement during the Late Early Bronze Age II. This complex consists of an open courtyard and two rectangular storerooms and a multi-roomed structure connected to it to the north. The two rectangular rooms lying on a northwest – southeast axis, measuring ca. 14.50m¹² in length¹³ (Fig. 1f, Fig. 2). The area of the courtyard topographically belongs to the lowest part of

See IRERP homepage for full bibliography on the project's work.

⁽www.geocities.com/irerp tr)

Erkanal 1996, 76, fig. 7; Erkanal-Günel 1997, 246-247, çizim 5, resim 10; Erkanal 1998, 388-390,

³ Erkanal 1996, 78-79.

⁴ Cf. Erkanal 1996, fig. 8.

⁵ Caskey 1958, fig. 1, pls. 33a, 34a-b.

⁶ Bossert 1967, plan 2; Marthari 1998, figs. 15 and 16, 26-27 (the latter three for the colour photographs of the fortifications).

Doumas 1972, figs. 17-18; Doumas 1990, 91;
 Doumas 1992, pl. VI.1.

⁸ Felten 1986, figs. 12-13.

⁹ Theochari-Parlama 1997, figs. 1-2, pic. 5.

¹⁰ Erkanal 1999.

Erkanal 1996, 77, çizim 1; Erkanal-Günel 1997, 248-249, çizim 1; Erkanal 1998, 391-392.

The excavation of this structure is impossible at the moment due to the modern and ancient structures surrounding it.

See Erkanal 1996, 77-78; Erkanal 1998, 384-387; Erkanal-Günel 1996, 312-313; Erkanal-Günel 1997, 241-244 for more detailed description of the structure.

Liman Tepe during the Late Early Bronze Age II period. The southern wall of the storerooms was built as a terrace wall facing the north, thus creating a secure place for an open courtyard at the centre of the settlement.

The pottery and small finds which have been found in situ within the storerooms in the courtyard and in House-11 to the north of the courtyard, provide us with evidence for the function and date of this "central complex" at Liman Tepe. An important group of stone phallic objects¹⁴, a pan like vessel (?)15 and a fragment of a bull rhyton16 were unearthed within the Liman Tepe "central complex" suggesting a cultic function for these structures¹⁷, while an olive green serpentine seal¹⁸, again found in the same context, might be considered as an indicator for the administrative character of this complex. The "central complex" at Liman Tepe must have been in use at least during the Late Early Bronze Age II period¹⁹.

This "central complex" must have served a function similar to the well known "corridor houses" of the Greek mainland²⁰ familiar from sites such as Lerna ("House of the Tiles"²¹ and "Building BG"²²), Thebes

("Fortified Building")23, Akovitika ("Megaron A and B")24, Aegina ("Haus am Felsrand" and "Weisses Haus")25, and possibly Zygouries ("House of the Pithoi")²⁶ and Tiryns ("Rundbau")²⁷. The Liman Tepe "central complex" must have been used as a communal area rather than a domestic one. The small finds and pottery found within the complex suggest a religious as well as an administrative character for this complex. The Liman Tepe "central complex" can be compared to the "corridor houses" of the Greek mainland in terms of the function²⁸ it played as a "special function area" within the citadel of the settlement.

As a result of excavations during 1980-1981 and since 1992, a large local pottery assemblage of the Early Bronze Age has been unearthed at Liman Tepe²⁹. Some imported pottery, stone vessels and various clay objects found along with local cultural material, provide us with important evidence about the maritime contacts of the settlement.

When the distribution of these finds within the settlement is considered, the most important group is from the Late Early Bronze Age II "central complex" (Fig. 1f; Fig. 2). A second area is located immediately to the north of the Early Bronze Age I

¹⁴ See Erkanal-Günel 1997, çizim 3 and resim 10, the latter for the stone phallus with a monkey's head.

¹⁵ Erkanal-Günel 1997, çizim 4.

¹⁶ Erkanal-Günel 1997, 243; Şahoğlu 2002 Levha 71c.

¹⁷ Cf. Erkanal-Günel 1997, 256; Erkanal 1998, 386.

The bell-shaped seal is being prepared for publication by Prof. Armagan Erkanal.

This period coincides with the LMT B V-2 and LMT B V-1b phases of the local Liman Tepe stratigraphy. See Şahoğlu 2002, Levha 116, for the chronology chart.

See Pullen 1986, fig. 4, for same scale plans of the known EBA "corridor houses" of the Aegean.

²¹ Caskey 1954, 1955a, 1955b, 1956, 1957, 1959, especially 1958, fig. 1, pl. 31a for a plan and view of "House of the Tiles".

Wiencke 1986, 41-45, see fig. 33 for a plan of "Building BG".

Aravantinos 1986, 57-63, figs. 53-54, pls. Id, IIa-c.
 Themelis 1970, fig. 1-2; Hägg & Konsola 1986, fig. 14.

²⁵ Felten 1986, 21-28, fig. 7-11.

²⁶ Pullen 1986, 73-78, fig. 71-73.

²⁷ Kilian 1986, 65-71, fig. 57-59.

²⁸ See Caskey 1955b, various articles in Hägg & Konsola 1986, Shaw 1987, Wiencke 1989 and Shaw 1990, for various comments on the function of the "corridor houses".

²⁹ See Erkanal-Erkanal 1983; Erkanal-Günel 1996; 1997; Erkanal 1997 (for colour photographs) and Erkanal 1998 for short comments on Liman Tepe EBA pottery. See Şahoğlu 2002 for the latest work on this material.

fortification (Fig. 1g)³⁰. While a third area, where goods reflecting overseas contacts have been unearthed, is in the building found within the Early Bronze Age II lower-town in front of the bastion (Fig 1h). Imported finds from other areas within the settlement are largely isolated and few in number.

Urfirnis sauceboat sherds from a local Early Bronze Age II context form the most important group reflecting the maritime contacts of Liman Tepe³¹. Until now, the presence of this pottery type in Anatolia was represented only by a group of sherds from Troy³². The examples from Liman Tepe, found in secure stratified contexts, form the largest and possibly the most informative group excavated in Anatolia to date.

Urfirnis sauceboat sherds have been uncovered in nearly every part of the settlement. All of the sherds are fine ware and very well fired. Nearly all the fragments pinkish-buff fabric. Another have a distinguishing characteristic is a bluish-gray core present in most sherds. Their surface has a mottled red to black colour while the application of "Urfirnis" is visible through the brush marks. All of the sherds have a metallic look and are of high quality. The thickness of the biscuit varies between 0.3 and 0.5 cm. The homogeneity of a large portion of this ceramic type is likely to be an indication that the vessels are products of a single workshop³³.

Although a complete sauceboat has not yet been unearthed at Liman Tepe, there are plenty of rims (Fig. 3a-d, 10), handles (Fig. 10), bases (Fig. 10) and spouts (Fig. 10), along with body fragments. Sherds preserved with a handle have a relief band placed on both sides of the handle, possibly in imitation of metal vessels. Similar relief-band decoration is also known from elsewhere in the Aegean³⁴.

When the sauceboat sherds from Liman Tepe are considered as a whole, they resemble some other examples from Mainland Greece, the Cyclades, Aegina and Troy. All the Urfirnis sauceboat examples found in Liman Tepe to date, are from Later Early Bronze Age I and Early Bronze Age II contexts. The best preserved examples though come from the Early Bronze Age I contexts especially from House 2 behind the Early Bronze Age I fortification wall.

One of these finds is the best preserved sauceboat found in Anatolia to date (Fig. 3d, 11). This vessel was discovered under a sealed ash layer in a burnt context³⁵ together with pedestalled bases, Troy A6 and A12 type ceramics (A6 types predominate). This context conforms to the chronology of the sauceboat sherds from Troy³⁶.

Other finds from Liman Tepe supporting this chronology are two imported painted sherds of the Keros-Syros Culture of the Cyclades³⁷. The sherds are very well fired and have a fine fabric (Fig. 3e). They have

Recent excavations have shown that this area belongs to the southern half of an Early Bronze Age 1/2 long house rectangle in plan.

³¹ Erkanal-Günel 1995, 273; Erkanal-Günel 1996, 313, resim 22

Blegen et al. 1950, Some "Early Aegean Ware" sherds from Middle and Late Troy I fig. 251, nos. 4, 10, 11; fig. nos. 3-6, 9, 17.

Analysis of these sherds is currently in progress within the course of the "Kastri Group Pottery: The Transmission of Style and Technology in the Early Bronze II Aegean" project, and the preliminary

results suggest that Liman Tepe sherds are most probably products of the same workshop.

of. Zervos 1957, nos. 180-181 for pictures and Karantzali 1996, fig. 42d for a drawing of an example in Syros and Wilson 1999, no. II-627-630 for Keos-Ayia Irini examples.

³⁵ Locus 1070, Phase LMT A VI-1c. See Şahoğlu 2002, 20-21, Levha 11a.

³⁶ Blegen et al. 1950, cf. figs. 251 and 252.

³⁷ Locus 1070. See Şahoğlu 2002, Levha 11b-d.

black geometric designs applied on a whitecream slip.

A surprising find contributing to this subject was unearthed at Bakla Tepe, south of Izmir. The latest occupation of the settlement on the high mound contemporary with Troy I, with characteristic Troy A6 and A12 ceramic types. Within these levels was found a silver amphoriskos headed pin (Fig. 8), also well known from the Early Cycladic II period in the Cyclades, especially from Naxos³⁸. The evidence so far suggests that the culture, which we have assigned to the Early Bronze Age I period in Liman Tepe and Bakla Tepe, partly overlaps with the Early Cycladic II period.

The "Late Early Bronze Age II" period at Liman Tepe³⁹ is marked by the appearance of a new group of well made fine ceramics found along with the continuing earlier Early Bronze Age II types. This new ceramic assemblage mainly consists of two distinct ware groups:

- 1- Black slipped and burnished fine wares;
 - 2- Red slipped and burnished fine wares.

The black slipped and burnished wares have grey coloured fabric with mica and small stone and white inclusions. They are all well fired and well burnished. The red slipped and burnished ceramics have an orange-brown / buff fabric with either no or fine inclusions. This group's most

characteristic feature is the red-washed outer surface.

In situ pottery from the "central complex" of Liman Tepe dating to the Late Early Bronze Age II period⁴⁰, both help to date the building and also provide evidence for the maritime contacts of Liman Tepe with the Aegean and Eastern Mediterranean.

Sherds of two handled cups and an incised pyxis have been found in the western compartment of this building (Fig. 1g)⁴¹. The best preserved of the two handled cups can be termed "bell-shaped" (Fig. 4a, 13). This example is the first bell-shaped cup to have been found on the Western Anatolian coastal region⁴³.

The "bell-shaped cup" of Liman Tepe is in the black burnished group and can be compared to those found at Tarsus⁴⁴ in southern Turkey, Ayia Irini⁴⁵, Naxos⁴⁶ and Delos-Mt. Kynthos⁴⁷ in the Cyclades, Samos-Heraion⁴⁸, Lefkandi⁴⁹ and Manika⁵⁰

⁴⁰ Phase LMT B V-2. See Şahoğlu 2002, 37-40, Levha 6b. Monumental building is named as "House 12" in Şahoğlu 2002.

⁴¹ Locus 1117, Şahoğlu 2002, Levha 53-66.

⁴² The term "bell-shaped" is used here to distinguish this two handled cup from the others that doesn't have the "s" profile that characterise the well known "bell-shaped" profile of the Late EB2 Aegean. The other two handled cups found at the site from the same contexts form a variation of this shape and are a new feature in the known Late EB2 assemblages of the Aegean. See Şahoğlu (in print) for a more detailed discussion of this shape.

⁴³ See Wilson 1999, 98-99 for the distribution table of this shape.

⁴⁴ Goldman 1956, nos. 488-489; Mellink 1986, 148; Spanos 1972, 88, TI701, TI/02.

⁴⁵ Caskey 1972, fig. 6, C.2, C.41.

⁴⁶ Marangou 1990, 88, No. 85.

⁴⁷ Plassart 1928, fig. 39-40; MacGillivray1980, 19-20, fig. 7, No. 64, 421, 425, 429, 436.

⁴⁸ Milojcic1961, taf. 47, no. 8, 12.

⁴⁹ French 1968, fig. 7, no. 6.

⁵⁰ Sampson 1985, fig. 60, no. 20-22, pic. 87a.

For other published amphoriskos headed pins in the Cyclades see: Doumas 1977, pl. L.d (Rhodinadhes Cemetery in Naxos); Marangou 1990, 62, no. 35 (Naxos Museum).

This label is partly or totally contemporary with "Kastri Group" assemblages of the Cyclades, "Lefkandi I" assemblages of the Greek mainland and EBA III early period of Central Anatolia.

in the Greek mainland. The "bell-shaped cup" of Liman Tepe is an important discovery for the establishment of secure chronological correlations between the Aegean and Anatolia.

A sherd of an incised pyxis from the same context (Fig. 1g) as the bell-shaped cup, though resembling examples of the incised pyxides from the Cyclades and mainland Greece, show some differences in terms of the shape of its handles⁵¹ (Fig. 4b, 15). But when the incised zig-zag decoration on its shoulder is considered, there seems to be much similarity with examples from Cycladic sites like Delos-Mt. Kynthos⁵² and Syros-Kastri⁵³ and Manika⁵⁴ on the Greek mainland.

A cut-away spouted jug fragment from the Late Early Bronze Age II structure in front of the bastion from the lower-town of Liman Tepe (Fig. 1h) is black burnished and has the characteristic fabric and surface treatment of the Late Early Bronze Age II black slipped and burnished wares unearthed in the "central complex". This sherd belongs to the spout of the vessel and is slipped and burnished both on the interior and exterior. The shape of the spout resembles similar

examples from Manika⁵⁵, Ayia Irini⁵⁶ and Bakla Tepe⁵⁷.

These Late Early Bronze Age II elements have been found in the "central complex" together with some Urfirnis sauceboat sherds as in Rapheina⁵⁸ and Pefkakia⁵⁹ in mainland Greece and Keos -Ayia Irini⁶⁰ in the Cyclades. A stone sauceboat crudely fashioned and made from local limestone was also found alongside the Late Early Bronze Age II material in the western storeroom of the "central complex" (Fig. 5, 9). The stone sauceboat is yellowishbeige in colour. The oval shaped body narrows towards the spout and ends with an out-turned rim at the end of the spout. This half-preserved example is the first of its kind in Western Anatolia.

The data currently available suggest that the "central complex" at Liman Tepe, which must have been used for a long period of time, was in use at least until the end of the Early Bronze Age II. Detailed investigations to establish the date of construction of these multi-phased structures have not yet been undertaken; the limited data at hand suggests a phase early in the Early Bronze Age II⁶¹.

Apart from the "Kastri Group" examples from within the "central complex", a black slipped and burnished tankard sherd (Fig. 4c) closely resembles examples from Mt.

⁵¹ The Liman Tepe example probably belongs to a triple composite pyxis group joined along their sides and have a common basket handle. For a similar example from Bakla Tepe see Erkanal 2003, 126, top photo.

MacGillivray 1980, 18-19, fig. 5, no.56, 433, 419, fig. 6. See Karantzali 1996, fig. 44 MD 7589 for a drawing of MacGillivray's fig. 6.

⁵³ Bossert 1967, fig. 5, no.2.

⁵⁴ Sampson 1985, fig. 64a, no.57, pl. 97.

⁵⁵ Cf. Sampson 1985, fig. 57.

⁵⁶ See Wilson 1999, 100 for the distribution of this shape.

⁵⁷ Similar cut-away spouted jugs recently unearthed at Bakla Tepe also share the same typological features with the Liman Tepe, Manika and Ayia Irini examples.

⁵⁸ See ceramic inventory of House A in Theocharis 1952, 142, 145, fig. 10.

⁵⁹ Cf. Christmann 1996, taf. 88.

⁶⁰ Wilson 1999, 134.

⁶¹ Erkanal-Günel 1997, 244.

Kynthos in Delos⁶². When a finely made dark grey burnished depas sherd from the same area is also taken into consideration (Fig. 6a, 12), nearly all the elements of the "Kastri Group" ceramic assemblage are found in levels dated to the end of the local Early Bronze Age II at Liman Tepe.

A few marble bowl fragments found in the citadel area of Liman Tepe can be compared to those of the Early Cycladic II period⁶³. The Liman Tepe examples consist of a rolled rim, conical bodied bowl (Fig. 6b, 14) and the flat base of another bowl (Fig. 6c). A recent surface collection from the Kulaksızlar marble workshop near Manisa by Rafet Dinc suggests that the site was used from the "Late Neolithic (?) to the Early Bronze Age 2"64. This site seems to be a major production centre for the beakers⁶⁵ and bowls⁶⁶ (Fig. 7) as well as the Kilia type idols all widely known in the Aegean⁶⁷. Most of the fragments are unfinished while some of them reflect high quality finishes. The tools used in the production of these vessels were also found in the survey⁶⁸. The source of the marble is suggested by Dinc to be at Mt. Harmandalı to the north of the site. The

discovery of this workshop brings to mind the possibility that at least some of the marble vessels distributed in the Aegean in the Neolithic and Early Bronze Age, - and widely accepted to be "Cycladic" in origin-might indeed have been produced on the Anatolian mainland and then distributed around the Aegean via a maritime exchange network. Future investigations no doubt will provide us with more data about the production and the distribution of these goods and the role of Western Anatolia in these processes.

During the excavations between 1992 and 1999 the Early Bronze Age levels at Liman Tepe have only been reached in seven 10x10m trenches. The preliminary analysis of the data demonstrates that Liman Tepe, surrounded by a fortification wall with horseshoe shaped bastions, was a wellorganised urban trade centre with administrative buildings. massive fortifications, lower-town and a probable harbour complex during the Early Bronze Age.

The Urfirnis sauceboats, which must have been in use for a long time at Liman Tepe, demonstrate that the settlement must have had overseas contacts from at least the end of the Early Bronze Age I. These sherds appear at the end of the local Early Bronze Age I and continue throughout the Early Bronze Age II period and into the late Early Bronze Age II, which is defined by the appearance of new pottery shapes alongside the continuing Early Bronze Age II pottery tradition at the site ⁶⁹. The "Kastri-Group" elements found at Liman Tepe include nearly all of the diagnostic forms of this group. The fact that elements of this group, which have

⁶² Cf. MacGillivray 1980, fig. 5, nos. 58, 119, 299, 434.

⁶³ Cf. Thimme 1977, nos. 297-303 for EC II rolled rim marble bowls.

⁶⁴ Dinç 1996, 21-24, çizim 5, nos. 108-133, çizim 6, nos. 134-167.27; Dinç 1997, 264, resim 17-18.

⁶⁵ Dinç 1996, 20-21, çizim 5, nos. 85-87, 89-107; 1997, 262-263, resim 14. The long vertical strip which is typical for these shapes is also attested in the Kulaksızlar fragments: see especially Dinç 1997, resim 14, no. 33 for a fully worked fragment with a lug hole on the vertical strip.

⁶⁶ Dinç 1996, çizim 5, nos. 78-83. Some of these shapes could have had a finish in a rolled rim bowl fashion especially nos. 80 and 82. But the published fragments are all unfinished except for no. 81 and the published data is not sufficient to make final comments on this matter.

⁶⁷ Cf. Coleman 1977, pl. 23, no. 103 for an "Aegean Late Neolithic" marble beaker from Kephala in Keos.

⁶⁸ Cf. Dinç 1996, 24-25, resim 16-17; 1997, 263, resim 15-16.

⁶⁹ Cf. Şahoğlu 2002, Levha 115 for the appearance of the new shapes after phases and Levha 116 for a comparative chronology chart.

been long-known in the Cyclades, mainland Greece and other Aegean islands, and which is of Anatolian origin, have been found together with some Urfirnis sauce-boat sherds in a local Late Early Bronze Age II Anatolian context, provides us with important information about interregional contacts. They will in turn help us to determine both the chronological limits of certain ceramic forms and refine the chronological correlations within the Aegean world⁷⁰.

Liman Tepe, situated in a central location within the Aegean, must have played an important role in the northern and southern trade networks of the Aegean during the Early Bronze Age. The data so far available suggests that this settlement must have been one of the most important trade centres of the Early Bronze Age.

The promising new finds at Liman Tepe, Bakla Tepe and now at Miletus⁷¹, have provided us with the first strong evidence that the Western Anatolian coastline south of Troy must have been an important participant in the "International Spirit" of the Aegean during the Early Bronze Age.

Dr. Vasıh Şahoğlu,

Ankara Üniversitesi, Dil ve Tarih–Coğrafya Fakültesi Arkeoloji Bölümü 06100 Sıhhiye-Ankara e-mail: sahoglu@humanity.ankara.edu.tr

⁷¹ Von Graeve 1999, 586, Resim 11.

See Renfrew 1972, 172, 533-534 fig. 11.2; Doumas 1977, 15, 25; Doumas 1988; Rutter 1979, Barber & MacGillivray 1980, (ed.) 1984, Sotirakopoulou 1993 for various views on the chronology and definition of the "Kastri Group" assemblage in the Aegean.

LIST OF FIGURES

Map	Map of the Aegean showing the sites mentioned in the text.	
Figure 1	General plan of Liman Tepe Early Bronze Age Settlement.	
Figure 2	Plan of the Late EB II "Central Complex" at Liman Tepe.	
Fig. 3a	Urfirnis sauce boat fragment, Liman Tepe. Cat. No. LMT 1175/1	
Fig. 3b	Urfirnis sauce boat fragment, Liman Tepe. Cat. No. LMT 7032	
Fig. 3c	Urfirnis sauce boat fragment, Liman Tepe. Cat. No. LMT 7102	
Fig. 3d	Ufirnis sauce boat, Liman Tepe. Cat. No. LMT 7210	
Fig. 3e	Painted Cycladic import, Liman Tepe. Cat. No. LMT7239/a	
Fig. 4a	Black burnished bell shaped cup fragment, Liman Tepe. Cat. No. LMT 6286/3	
Fig. 4b	Incised pyxis fragment, Liman Tepe. Cat. No. LMT 6298	
Fig. 4c	Black burnished tankard fragment, Liman Tepe. Cat. No. LMT 9220	
Fig. 5	Stone "sauce boat" fragment, Liman Tepe. Cat. No. LMT 6250	
Fig. 6a	Depas fragment, Liman Tepe. Cat. No: LMT 6685	
Fig. 6b	Marble rolled rim bowl fragment, Liman Tepe. Cat. No. LMT 7096	
Fig. 6c	Marble bowl base, Liman Tepe. Cat. No. LMT 9278	
Fig. 7	Marble Vessel Fragments from Kulaksızlar workshop (After Dinç 1996, Çizim 5).	
Fig. 8:	Silver "amphoriskos headed pin", Bakla Tepe. Cat No: BT	
Fig. 9	Stone "sauce boat", Liman Tepe. Cat. No. LMT 6250	
Fig. 10	Photo of various urfirnis sauceboat fragments, Liman Tepe.	
	Cat Nos: LMT 9147; LMT 6470; LMT 7106/1; LMT 5246; LMT 5339.	
Fig. 11	Photo of an urfirnis sauce boat, Liman Tepe. Cat. No. LMT 7210	
Fig. 12	Photo of the depas, Liman Tepe. Cat. No. LMT 6685	
Fig. 13	Photo of the bell shaped cup, Liman Tepe. Cat. No. LMT 6286/3.	
Fig. 14	Photo of a marble bowl fragment, Liman Tepe. Cat. No. LMT 7096	
Fig. 15	Photo of an incised pyxis, Liman Tepe. Cat. No. LMT 6298	

BIBLIOGRAPHY

Aravantinos 1986	V. L. Aravantinos, "The EH II Fortified Building at Thebes: Some Notes on its Architecture", in: <i>Hägg-Konsola 1986</i> , 57-63.
Barber-MacGillivray 1984	R.L.N. Barber-J.A. MacGillivray (eds.), <i>The Prehistoric Cyclades. Contribution to a Workshop on Cycladic Chronology</i> (1984).
Blegen et.al 1950	C.W. Blegen-J.L. Caskey-M. Rawson-J. Sperling, <i>Troy I: General Introduction. The First and Second Settlements</i> (1950).
Bossert 1967	E.M. Bossert, "Kastri auf Syros", ADelt Vol. 22 (1967) 53-76.
Caskey 1954	J.L. Caskey, "Excavations at Lerna 1952-53", Hesperia Vol. 23 (1954) 3-30.
Caskey 1955a	J.L. Caskey, "Excavations at Lerna 1954", Hesperia Vol. 24 (1955) 25-49.
Caskey 1955b	J.L. Caskey, "House of the Tiles at Lerna: An Early Bronze Age Palace", $Archaeology\ Vol.\ 8\ (1955)\ 116-120.$
Caskey 1956	J.L. Caskey, "Excavations at Lerna 1955", Hesperia Vol. 25 (1956) 147-173.
Caskey 1957	J.L. Caskey, "Excavations at Lerna 1956", Hesperia Vol. 26 (1957) 142-163.
Caskey 1958	J.L. Caskey, "Excavations at Lerna 1957", Hesperia Vol. 27 (1958) 125-144.
Caskey 1959	J.L. Caskey, "Activities at Lerna 1958-1959", Hesperia Vol. 28 (1959) 202-207.
Caskey 1972	J.L. Caskey, "Investigations in Keos, Part II: A Conspectus of Pottery", <i>Hesperia Vol.</i> 41 (1972) 357-401.
Christmann 1996	E. Christmann, Die Deutsche Ausgrabungen auf der Pefkakia - Magula in Thessalien II: Die Frühe Bronzezeit (1996).
Coleman 1977	J.E. Coleman, Keos I: Kephala, A Late Neolithic Settlement and Cemetery (1977).
Dinç 1996	R. Dinç, "1994 Yılı Akhisar – Kulaksızlar Mermer İdol Atölyesi Yüzey Araştırmaları", XIII. AST (1996) 11-41.
Dinç 1997	R. Dinç, "Kulaksızlar Mermer İdol Atölyesi ve Çevre Araştırmaları", <i>XIV. AST</i> (1997) 255-282.
Doumas 1972	C. Doumas, "Notes on Early Cycladic Architecture", AA Vol. 87 (1972) 151-170.
Doumas 1977	C. Doumas, Early Bronze Age Burial Habits in the Cyclades. Studies in Mediterranean Archaeology Vol. 48.
Doumas 1988	C. Doumas, "Early Bronze Age in the Cyclades: Continuity or Discontinuity?", in E. French-K.A. Wardle (eds.), <i>Problems in: Greek Prehistory</i> (1988) 21-29.
Doumas 1990	C. Doumas, "Weapons and Fortifications", in: Marangou 1990, 90-92.
Doumas 1992	C. Doumas, "An Early Cycladic 'Hook - Tang' Spearhead from Naxos" in: G.C Ioannides (ed.), <i>Studies in Honour of Vassos Karageorghis</i> (1992) 67-68.
Doumas-La Rosa 1997	C. Doumas-V. La Rosa (eds.), Poliochni e L'Antica et'a del Bronzo Nell'Egeo Settentrionale (1997)

Erkanal-Erkanal 1983 A. Erkanal-H. Erkanal, "Vorbericht über die Grabungen 1979 im Prähistorischen Klazomenai/Liman Tepe", Hacettepe Üniversitesi Edebiyat Fakültesi Dergis, Vol. 1

(1983) 163-183.

Erkanal 1996 H. Erkanal, "Early Bronze Age Urbanization in the Coastal Region of Western

Anatolia" in: Y. Sey (ed.), Housing and Settlement in Anatolia, a Historical

Perspective (1996) 70-82.

Erkanal 1997 H. Erkanal, Archaeological Researches at Liman Tepe – A Guide (1997).

Erkanal 1998 H. Erkanal, "1996 Yılı Liman Tepe Kazıları", XIX. KST – I (1998) 279-298.

Erkanal 1999 H. Erkanal, "Early Bronze Age Fortification Systems in the Izmir Region", in: P.P.

Betancourt-V. Karageorghis-R. Laffineur-W.D. Niemeier (eds.), MELETEMATA Studies in Aegean Archaeology Presented to Malcolm H. Wiener as he Enters his 65th

Year. Aegaeum 20 (1999) 237-242.

Erkanal 2003 H. Erkanal, "Bakla Tepe", ARKEOAtlas 2 (2003) 123.

Erkanal-Günel 1995 H. Erkanal-S. Günel, "1993 Liman Tepe Kazısı", XVI. KST – I (1995) 263-279.

Erkanal-Günel 1996 H. Erkanal-S. Günel, "1994 Liman Tepe Kazıları", XVII. KST – I (1996) 305-327.

Erkanal-Günel 1997 H. Erkanal-S. Günel, "1995 Yılı Liman Tepe Kazıları", XVIII. KST – I (1997) 231-260.

Felten 1986 F. Felten, "Early Urban History and Architecture of Ancient Aegina", in: Hägg-

Konsola 1986, 21-28.

French 1968 D. French, "The Pottery", in: M. R. Popham-L. H. Sackett (eds.), Excavations at

Lefkandi, Euboea 1964-66 (1968) 8.

Goldman 1956 H. Goldman, Excavations at Gözlü Kule, Tarsus Vol. II: From the Neolithic Through

the Bronze Age (1956).

Hägg-Konsola 1986 R. Hägg-D. Konsola (eds.), Early Helladic Architecture and Urbanization

Studies In Mediterranean Archaeology Vol. LXXVI (1986).

Karantzali 1996 E. Karantzali, Le Bronze Ancien dans les Cyclades et en Crète. Les relations entre les

deux régions Influence de la Grèce Continentale. British Archaeological Reports 631

(1996).

Kilian 1986 K. Kilian, "The Circular Buillding at Tiryns", in: Hägg-Konsola 1986 (1986) 65-71.

MacGillivray 1980 J. A. MacGillivray, "Mount Kynthos in Delos: The Early Cycladic Settlement", BCH

Vol. CIV (1980) 3-45.

Marangou 1990 L. Marangaou (ed.), Cycladic Culture: Naxos in the Third Millennium B.C. (1990).

Marthari 1998 M. Marthari, Syros- Chalandriani, Kastri: From the Investigations and Protection to

the Presentation of an Archaeological Site (1998).

Mellink 1986 M.J. Mellink, "The Early Bronze Age in Western Anatolia", in: G. Cadogan (ed.), End

of the Early Bronze Age in the Aegean (1986), 139-152.

Milojcic 1961 V. Milojcic, Samos I: Die Prähistorische Siedlung unter dem Heraion – Grabung 1953

und 1955 (1961).

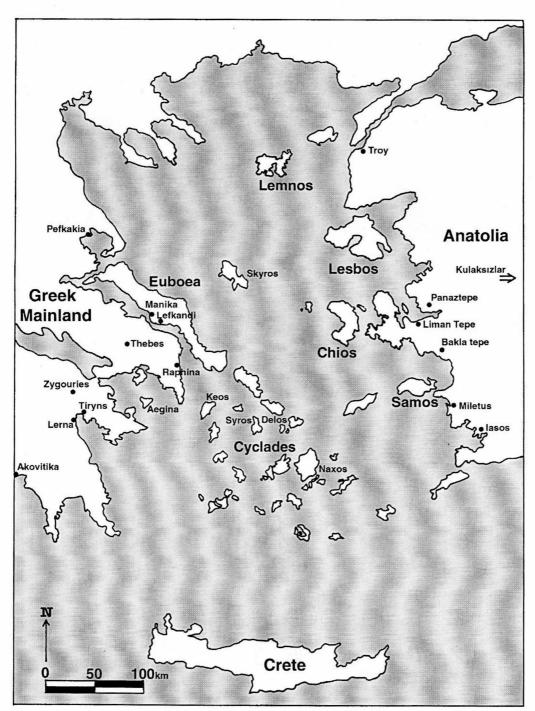
Plassart 1928 A. Plassart, Les Sanctuaries et les Cultes du Mont Cynthe (1928).

Pullen 1986 D. Pullen, "A House of Tiles' at Zygouries? The Function of Monumental Early

Helladic Architecture", in: Hägg-Konsola 1986, 73-84.

Interregional Contacts around the Aegean during the Early Bronze Age:

Renfrew 1972	C. Renfrew, The Emergence of Civilisation: The Cyclades and the Aegean in the Third Millennium B.C. (1972).
Rutter 1979	J. Rutter, Ceramic Change in the Aegean Early Bronze Age. The Kastri Group, Lefkandi I and Lerna IV: A Theory Concerning the Origin of Early Helladic III Ceramics. Institute of Archaeology, University of California, Occasional Paper 5 (1979).
Sampson 1985	A. Sampson, Manika I: An Early Helladic Town in Chalkis (1985).
Shaw 1987	J. Shaw, "The Early Helladic II Corridor House: Developement and Form", AJA 91 (1987) 59-79.
Shaw 1990	J. Shax, "Early Helladic II Corridor House: Problems and Possibilities", in: P. Darcque-R. Treuil (eds.), <i>L'Habitat Egéen Prehistorique</i> (BCH Supplement XIX) (1990) 183-194.
Sotirakopoulou 1993	P. Sotirakopoulou, "The Chronology of the Kastri Group Reconsidered", BSA Vol. 88 (1993) 5-20.
Spanos 1972	P.Z. Spanos, Untersuchungen über den bei Homer 'depas amphikypellon' genannten Gefässtypus. IstMitt Beiheft 6 (1972).
Şahoğlu 2002	V. Şahoğlu, Liman Tepe Erken Tunç Çağı Seramiğinin Ege Arkeolojisindeki Yeri ve Önemi / Early Bronze Age Pottery from Liman Tepe: Its Place and Importance in the Archaeology of the Aegean. Unpublished PhD Thesis, Ankara University (2002).
Şahoğlu (in print)	V. Şahoğlu, "Crossing Borders: İzmir Region as a Bridge Between the East and the West during the Early Bronze Age", in: Gillis, C. et al. (eds.), <i>Trade and Production in Premonetary Greece VIII: Crossing Borders</i> , 12-13 December 1998, Athens
Themelis 1970	P. Themelis, "Early Helladic Megaron at Akovitika in Messenia", $AAA 3$, (1970) 303-311.
Theochari-Parlama 1997	M. Theocari-L. Parlama, "Palamari Skyros: The Early Bronze Age Fortified Settlement", in: <i>Doumas-La Rosa 1997</i> , 344-356.
Theocaris 1952	D. Theocaris, "Anaskaphe en Arapheni", Praktika (1952) 129-151.
Thimme 1977	J. Thimme (ed.), Art and Culture of the Cyclades in the Third Millennium B.C. (1977).
Von Graeve 1999	W. von Graeve, "1997 Yılı Milet Çalışmaları", XX. KST - I (1999) 583-605.
Wieneke 1986	M.H. Wiencke, "Building BG at Lerna", in: Hägg-Konsola 1986, 41-45.
Wiencke 1989	M.H. Wiencke, "Change in Early Helladic II", AJA 93 (1989) 495-509.
Wilson 1999	D.E. Wilson, Keos IX: Ayia Irini: Periods I-III The Neolithic and Early Bronze Age Settlements, Part 1: Pottery and Small Finds (1999).
Zervos 1957	C. Zervos, L'art des Cyclades du début a la fin de l'age du bronze, 2500-1100 Avant notre ére (1957).



Map: Sites mentioned in the text

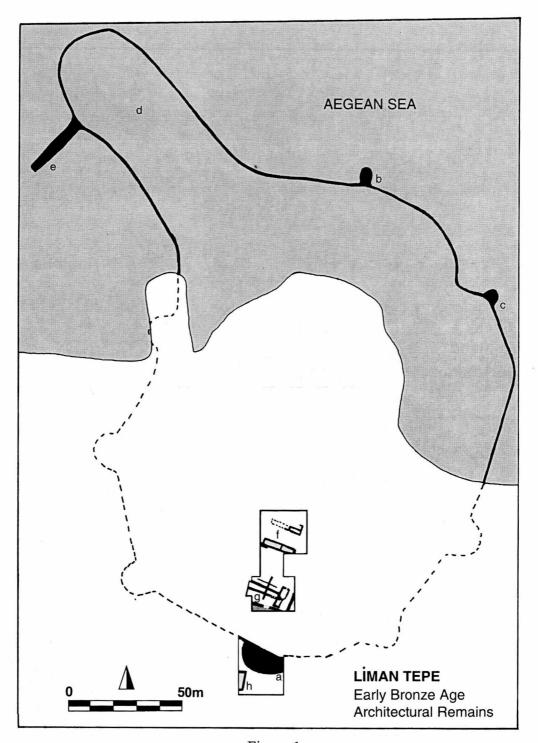


Figure 1

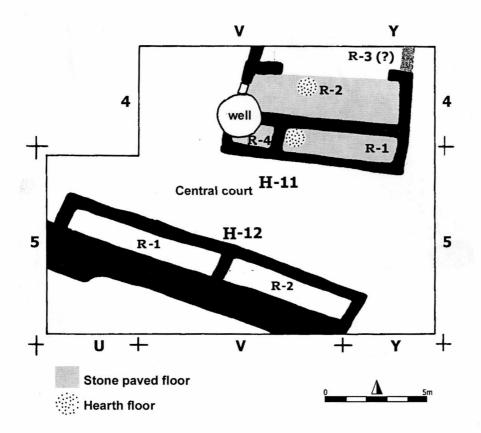


Figure 2

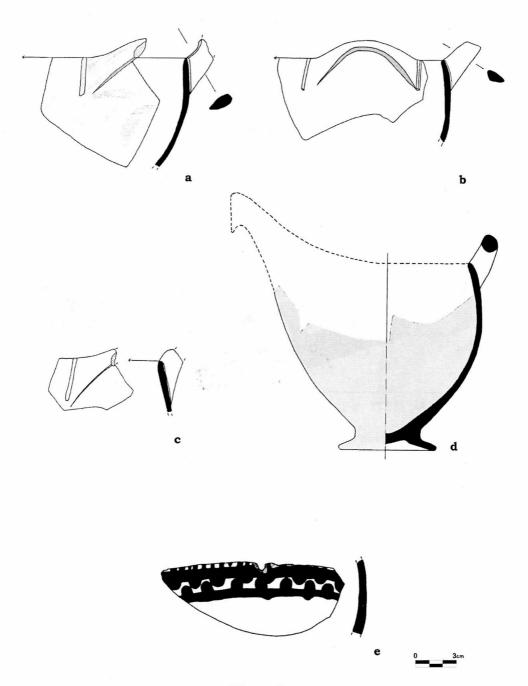
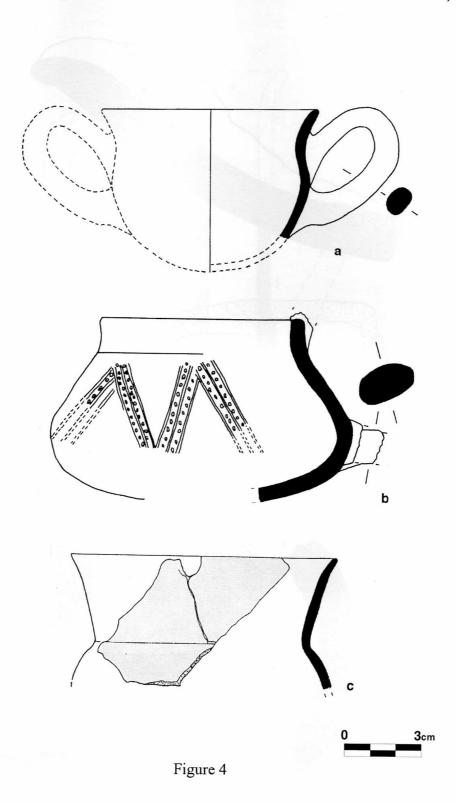
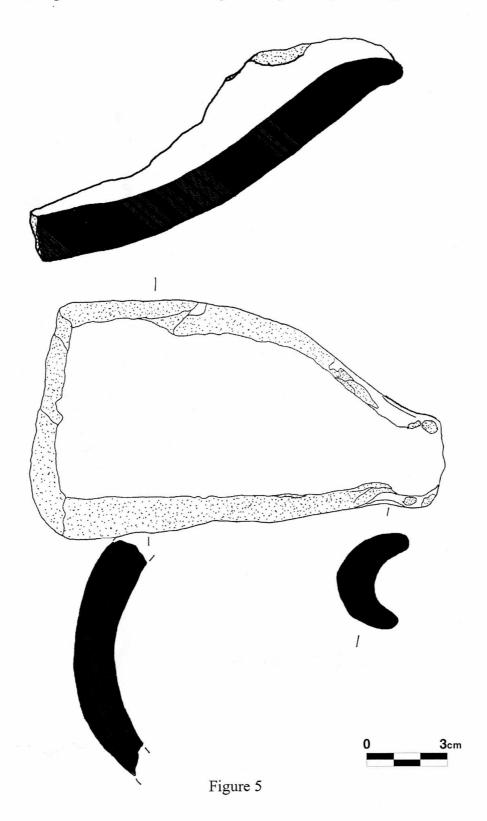
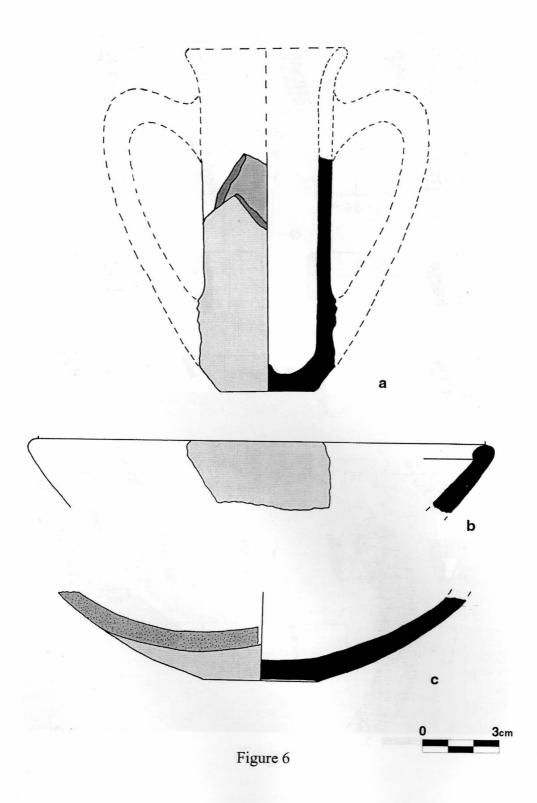


Figure 3



113





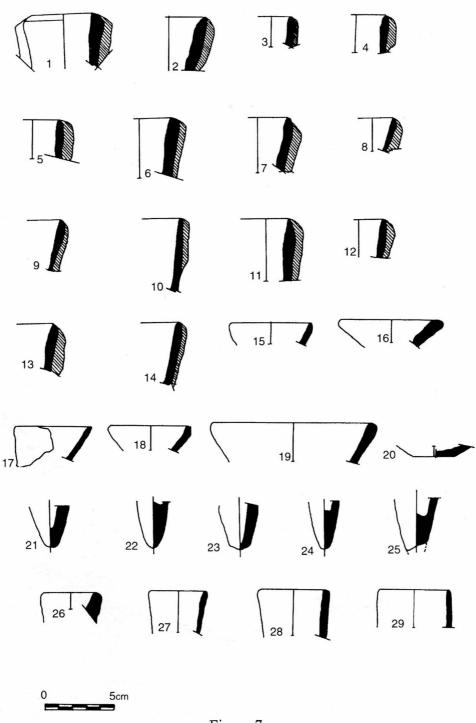


Figure 7



Figure 10



Figure 11



Figure 12



Figure 13




Figure 14




Figure 15