Türkiye İnsansız Hava Araçları Dergisi

https://dergipark.org.tr/tr/pub/tiha

e-ISSN 2687-6094

## 2024: 6(2); 42-55



## **Operational Challenges and Prioritization of Potential Solutions for Integrating Vertiports into Airports**

#### Arif Tuncal 1\*10

International Science and Technology University, Department of Aviation Systems and Technologies, 02-264, Warsaw, Poland; (arif.tuncal@istu.edu.pl; atuncal@gmail.com)



\* Corresponding Author: arif.tuncal@istu.edu.pl

#### **Research Article**

**Citation**: Tuncal, A. (2024). Operational Challenges and Prioritization of Potential Solutions for Integrating Vertiports into Airports. *Turkish Journal of Unmanned Aerial Vehicles*, 6(2), 42-55.

Received	: 28.06.2024
Revised	: 14.08.2024
Accepted	: 03.10.2024
Published	· 31 12 2024

#### Abstract

Özet

The integration of vertiports into airports for eVTOL/UAV flights poses operational challenges. The aim of the study was to propose and prioritize solutions to overcome these challenges. A comprehensive literature review identified remote vertiport networks, geofencing technology, dedicated airspace corridors, advanced collision avoidance systems and dynamic airspace management as potential solutions. These solutions were prioritized using the Analytic Hierarchy Process (AHP) based on criteria such as safety, cost, efficiency, feasibility, and sustainability. Dynamic airspace management (=0.396) was the highest priority, followed by remote vertiport networks (=0.385), dedicated airspace corridors (=0.273), geofencing technology (=0.205), and advanced collision avoidance systems (=0.137). The study highlights the importance of dynamic data sharing and real-time planning through integrated ATM/UTM systems, enhanced by AI technologies, to ensure safety and efficiency. In addition, the development of remote vertiport networks and dedicated airspace corridors is essential to manage growing air traffic and ensure the safe coexistence of eVTOL/UAVs and traditional aircraft. Geofencing technology and advanced collision avoidance systems are also essential to maintain safety and operational integrity. It is recommended that future studies focus on the integration of ATM/UTM and the application of artificial intelligence. Continued collaboration between UAM stakeholders is essential to develop effective integration strategies.

**Keywords**: Airport, electric vertical take-off and landing, unmanned aerial vehicle, unmanned traffic management, urban air mobility, vertiport.

Vertiportların eVTOL/UAV uçuşları için havalimanlarına entegrasyonu fırsatlarla beraber operasyonel

## Havalimanlarına Vertiportların Entegrasyonundaki Operasyonel Zorluklar ve Potansiyel Çözümlerin Önceliklendirilmesi

\* Sorumlu Yazar: arif.tuncal@istu.edu.pl

#### Araştırma Makalesi

Alıntı: Tuncal, A. (2024). Havalimanlarına Vertiportların Entegrasyonundaki Operasyonel Zorluklar ve Potansiyel Çözümlerin Önceliklendirilmesi. *Türkiye* İnsansız Hava Araçları Dergisi, 6(2), 42-55. (in English)

: 28.06.2024

: 14.08.2024

: 03.10.2024

: 31.12.2024

Geliş

Revize

Kabul

Yayınlama

zorlukları da beraberinde getirmektedir. Bu çalışmanın amacı, bu zorlukların üstesinden gelmek için çözümler önermek ve bu çözümleri önceliklendirmektir. Kapsamlı bir literatür taraması sonucunda havalimanı civarında vertiport ağları, coğrafi sınır belirleme teknolojisi, ayrılmış hava sahası koridorları, ileri çarpışma önleme sistemleri ve dinamik hava sahası yönetimi gibi potansiyel çözümler belirlenmiştir. Bu çözümler emniyet, maliyet, verimlilik, uygulanabilirlik ve sürdürülebilirlik kriterlerine dayalı olarak Analitik Hiyerarşi Süreci (AHP) kullanılarak önceliklendirilmiştir. Dinamik hava sahası yönetimi (=0.396) en yüksek önceliğe sahipken, bunu sırasıyla havalimanı civarına konumlandırılan vertiport ağları (=0.385), ayrılmış hava sahası koridorları (=0.273), coğrafi sınır belirleme teknolojisi (=0.205) ve ileri çarpışma önleme sistemleri (=0.137) takip etmiştir. Çalışma uçuş emniyeti ve verimliliği sağlamak için entegre ATM/UTM sistemleri aracılığıyla dinamik veri paylaşımı ve gerçek zamanlı planlamanın, yapay zeka teknolojileriyle desteklenmesinin önemini vurgulamaktadır. Ayrıca artan hava trafiğini yönetmek ve eVTOL/UAV'ların geleneksel hava araçlarıyla emniyetli bir şekilde bir arada bulunmasını sağlamak için havalimanı civarına konumlandırılan vertiport ağlarının ve ayrılmış hava sahası koridorlarının geliştirilmesi gereklidir. Coğrafi sınır belirleme teknolojisi ve ileri çarpışma önleme sistemleri de operasyonel bütünlüğü sürdürmek için önemlidir. Gelecek çalışmaların ATM/UTM entegrasyonuna ve bu entegrasyonda yapay zekanın uygulanmasına odaklanması önerilmektedir. UAM paydaşları arasındaki sürekli iş birliği, etkili entegrasyon stratejileri geliştirme sürecine fayda sağlayacaktır.

**Anahtar Kelimeler**: Havalimanı, elektrikli dikey kalkış ve iniş hava aracı, insansız hava aracı, insansız hava araçları trafik yönetimi, kentsel hava hareketliliği, vertiport.

## 1. Introduction

Urbanization leads to an increase in the volume of traffic in cities, resulting in traffic congestion. Congestion causes delays, inconvenience, economic loss and air pollution (Afrin & Yodo, 2020; Jain et al., 2018). These negative effects are particularly pronounced for transport between airports and city centers, which are often located far from city centers and are often chosen for their short travel times. The provision of efficient and modern transport services between cities and airports is therefore of paramount importance (Caulfield et al., 2013).

The development of Urban Air Mobility (UAM) technologies may offer a potential solution to the challenge of providing efficient and modern transport services between cities and airports. The current period is one of great excitement for those involved in the development of UAM, as it represents a significant opportunity to fundamentally change the paradigm of urban transport (Cizrelioğulları et al., 2022; Gillis et al., 2021; Tuncal & Uslu, 2021). Defined as intra-city air mobility, UAM encompasses Electric Vertical Take-Off and Landing (eVTOL) vehicles, including Unmanned Aerial Vehicles (UAVs). eVTOLs/UAVs have the potential to radically change urban transport infrastructure in the near future. It is expected that in the near future (Ackerman et al., 2021; Clarke et al., 2019; Lombaerts et al., 2020; McQueen, 2021; Qu et al., 2023). The benefits of eVTOLs/UAVs include reduced noise and emissions, increased safety, and vertical take-off and landing capabilities. eVTOLs/UAVs represent a promising solution to the urban transport challenge, providing a faster, more efficient and environmentally friendly way to travel point-to-point, offering an alternative to traditional ground transport (Eissfeldt, 2020; Guida et al., 2023; Kleinbekman et al., 2018; Mudumba et al., 2021; Raigoza et al., 2022; Rothfeld et al., 2021; Yang et al., 2020).

Traffic congestion between airports and cities is becoming increasingly problematic, making it difficult for travelers to reach their destinations. In response to this challenge, the concept of UAM is emerging as a promising solution. The proposal is to build dedicated landing infrastructure, called "vertiports", directly at airports. This initiative aims to integrate eVTOLs/UAVs into the broader framework of urban transport. Vertiports are designed to facilitate the functionality of eVTOLs/UAVs, serving both passenger and cargo operations within urban and suburban landscapes (Thu et al., 2022; Zelinski, 2020). The planned and effective integration of vertiports into airports plays a critical role in maximizing the potential of UAM (Park et al., 2020). However, in order to ensure the successful and sustainable implementation of vertiports at airports, it is essential that factors such as space constraints, operational requirements and safety concerns are considered. The growing demand for air travel is driving the continuous upgrading of airport infrastructure, which is becoming increasingly complex (Abeyratne & Abeyratne, 2014; Zanin & Lillo, 2013). Similarly, increased traffic volume leads to more complex operations (Cheng, 2004; Sridhar et al., 2008; Tomaszewska et al., 2018; Xie et al., 2004; Zhang, 2019). In order to prevent any accidents or incidents, all safety concerns are given the highest priority at airports (Chang et al., 2015; Janic, 2000; Koscak et al., 2019).

The evolution of the UAM concept is leading to the emergence of vertiport implementations at airports. Airport vertiport operations allow eVTOLs/UAVs to operate independently of aircraft traffic and existing airport operations. Such operations can use either existing airport infrastructure or dedicated vertiport facilities. It may be necessary to construct separate vertiport facilities and implement special approach and departure procedures in the event that air traffic volumes affect operations (Michael & Meyers, 2022). The first vertiport passenger terminal in Europe was unveiled at Pontoise-Cormeilles airport in France, providing a complete passenger experience for future eVTOL/UAV operations. A vertiport has also been built at Rome's Fiumicino airport following a successful test flight, paving the way for the introduction of UAM services by 2024 (Volocopter, 2022). In the meantime, São Paulo Airport is developing plans to construct a vertiport hub, with the objective of connecting Guarulhos to other areas where eVTOLs/UAVs are in operation, by 2026 (Future Travel Experience, 2022). Furthermore, a passenger terminal testbed has been unveiled at Pontoise-Cormeilles airfield in France, offering a comprehensive passenger experience for prospective eVTOL/UAV operations (Groupe ADP, n.d.). In addition to these existing projects, the planned vertiport hub development at Al Maktoum Airport in Dubai is anticipated to commence commercial operations by the targeted timeframe of 2025-2026 (Vitale, 2023).

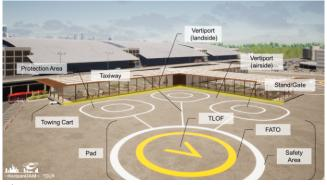
A review of the literature on vertiport studies revealed that the majority of research has focused on the design aspects (Peng et al., 2022; Preis, 2021; Preis, 2023; Taylor et al., 2020; Yedavalli, 2021; Zelinski, 2020), operations (Ellis et al., 2023; Preis & Hornung, 2022; Schweiger & Preis, 2022; Song et al., 2021) and capacity (Brunelli et al., 2023; Preis & Vazquez, 2022; Rimjha & Trani, 2021; Unverricht et al., 2024; Vascik & Hansman, 2019). A recent study has been conducted to develop an analytical model for eVTOL/UAV as air taxi operations and their capacity impact on airports (Ahrenhold et al., 2021). However, there appears to be a noticeable gap in the literature concerning the integration of vertiports into airports. Addressing this critical gap is essential for the successful implementation of UAM.

The aim of the study is to propose solutions to overcome the challenges associated with the integration of vertiports into airports and to prioritizes these solutions using the Analytic Hierarchy Process (AHP). This study is important because it serves as a valuable resource for policy makers, airport operators, air navigation service providers, Unmanned Traffic Management (UTM) service providers and other stakeholders involved in the development of vertiport infrastructure. It also helps to identify key research gaps that need to be filled to ensure the safe and efficient integration of vertiports into airports.

The study acknowledges a number of limitations. These include difficulties in keeping data up to date due to rapid advances in eVTOL/UAV technologies, potential limitations in scope due to regulatory issues and differences in infrastructure, and reliance on existing research without introducing new findings. Despite these limitations, the study remains significant in providing a thorough overview of the challenges and prioritizing solutions associated with integrating vertiports into airports. This research will help shape policies and regulations to ensure the safe and efficient integration of vertiport infrastructure into the aviation system. The study first examined the topology of vertiports and then detailed the challenges and proposed solutions for integrating vertiports into airports based on existing literature.

#### 2. Vertiport Topology

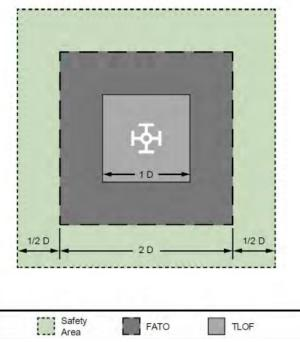
A vertiport is comprised of a series of essential and optional components, each of which contributes to the overall functionality and safety of the facility. The fundamental building blocks, illustrated in Figure 1, include one or more Final Approach and Take-off (FATO) areas, which serve as designated zones for the critical phases of flight operations. Additionally, vertiports comprise one or more Touchdown and Liftoff (TLOF) areas, which provide the specific locations for eVTOLs/UAVs to land and take-off. Protection areas are of great importance in ensuring the safety and security of both aircraft and personnel. They serve to mitigate potential hazards. Furthermore, taxiways and/or taxi-routes are established to facilitate the movement of aircraft within the vertiport, ensuring efficient ground operations. Finally, stands are designated spots where aircraft can be parked, serviced, or boarded, enhancing the operational capacity of the vertiport (Australia CASA, 2023).



**Figure 1.** Vertiport topology terms used in the context of UAM (Schweiger & Preis, 2022).

#### 2.1. Final Approach and Take-off (FATO)

The FATO area represents a fundamental component of vertiports designed for UAM. It serves to facilitate aircraft operations, and each vertiport must be equipped with at least one FATO (Ahn & Hwang, 2022). This area is a designated flat zone that has been specifically designed to facilitate safe and precise maneuvers for eVTOLs/UAVs. It plays a crucial role in ensuring the safety and efficiency of autonomous ondemand flight operations (Yang & Wei, 2021). The FATO may be located at ground level, on elevated structures, or at roof-top level. The TLOF, depicted in Figure 2, is situated at the center of the FATO. It is surrounded by the safety area. It is recommended that the FATO and the safety area share the same shape as the TLOF, which may be circular, square or rectangular (Michael & Meyers, 2022).



**Figure 2.** FATO, TLOF, and safety area (Michael & Meyers, 2022).

## 2.2. Touchdown and Lift-off Area (TLOF)

A vertiport necessitates the presence of a TLOF in all instances where an aircraft is anticipated to touch down or take-off within the confines of a FATO or stand. The location, dimensions and construction of TLOFs are of great importance for the safety of operations. It should be capable of accommodating the largest eVTOL/UAV intended for service, ensuring sufficient friction, an obstacle-free surface, resistance to downwash and outwash effects, and effective drainage. Whether situated within the FATO or colocated with eVTOL/UAV stands, the TLOF must be able to bear the appropriate load, be centered accordingly, and maintain slopes not exceeding 2 percent to prevent water accumulation and ensure safe aircraft maneuvering (Australia CASA, 2023).

#### 2.3. Gates/ Stands

Gates are an essential component of vertiports, providing a safe and efficient way for eVTOLs/UAV to load and unload passengers and cargo. Gates are typically located at the edge of the vertiport's TLOF or FATO, and they provide a designated area for passengers and cargo to board and disembark from aircraft (Ahn & Hwang, 2022).

Gates are designed to accommodate the specific needs of the eVTOLs/UAVs that operate at the vertiport. The size of the gate must be large enough to accommodate the aircraft's wingspan and tail rotor, and the gate must be able to support the weight of the aircraft. Furthermore, gates must be equipped with charging facilities. These positions represent critical resources that influence the capacity of vertiports and their ability to accommodate the fleet of eVTOLs/UAVs (Jin et al., 2024).

#### 2.4. Taxiways

Taxiways constitute another essential component of vertiports, providing a safe and efficient means for eVTOLs/UAVs to navigate within the vertiport. They typically consist of paved surfaces linking gates, FATOs, and other areas. Taxiways are tailored to meet the specific operational requirements of eVTOLs/UAVs at the vertiport. The width of the taxiway should be sufficient to accommodate the wingspan of the aircraft, while also supporting its weight (Scott, 2022; Zhang et al., 2022).

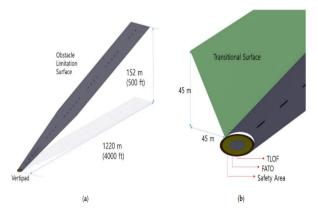
#### 2.5. Vertiports Surfaces

The final approach and take-off for eVTOL/UAV is of critical importance, as accurate location information

and vertical height guidance are essential for the creation of a secure operational environment (Pradeep & Wei, 2018; Ye et al., 2020). The approach/departure surface is centered on each approach/departure path for aircraft and begins at the edge of the FATO area. The slope of the runway is 8:1 (horizontal to vertical) and extends horizontally for 4.000 feet (1.220 meters) from the starting point. At the conclusion of this distance, the surface attains a width of 500 feet (152 meters) and an elevation of 500 feet (152 meters) above the vertiport. Transitional surfaces are situated in an outward and upward direction from the lateral boundaries of the primary surface and approach surfaces. These surfaces have a slope ratio of 2:1 (horizontal to vertical) and extend horizontally for 250 feet (76 meters) from the centerline of the primary and approach surfaces (Michael & Meyers, 2022).

In order to ensure the safety of aircraft operations, is imperative that the area under the it approach/departure surface is free of penetrations and obstructions. In the case of TLOFs that are designed to accommodate multi-directional operations, minimum separation of 135 degrees is required between two surfaces. A separation distance of 60 meters between two FATOs is proposed as a reference for simultaneous helicopter operations where the maximum take-off weight does not exceed 3175 kg (European Union Safety Agency, 2022).

Figure 3(a) depicts the approach/departure surface with an 8:1 slope extending 1220 meters from the FATO, with a width of 152 meters at a height of 152 meters. Figure 3(b) illustrates the transitional surface extending outward and upward with a 2:1 slope from the lateral boundaries of the approach surface. Figure 4 depicts the dimensions of an omnidirectional obstacle-free volume, including angles and heights associated with the approach/departure and transitional surfaces.



**Figure 3**. Approach/departure surface and transitional surface with a 1:8 slope: (a) approach/ departure surface; (b) transitional surface (Ahn & Hwang, 2022).

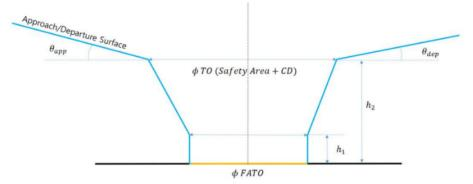
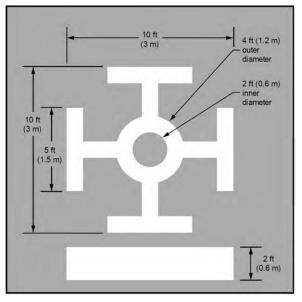


Figure 4. Dimensions of an omnidirectional obstacle-free volume (Ahn & Hwang, 2022).

#### 2.6. Marking and Lighting

The alignment markings and lighting of flight paths are regarded as optional elements in vertiports, providing visual guidance for pilots when necessary. The vertiport identification marking serves to indicate the location of the vertiport and to highlight the TLOF, as depicted in Figure 5. Lighting is a vital component for night-time operations, assisting pilots in locating the vertiport and outlining its operational area. Wind cones play a pivotal role in indicating wind direction and magnitude. For night-time operations at vertiports, an identification beacon is a mandatory requirement; however, this requirement does not apply to vertiports located at airports (Michael & Meyers, 2022).



**Figure 5.** Vertiport identification symbol (Michael & Meyers, 2022).

#### 3. Challenges to The Operational Demands of Integrating Vertiports into Existing Airports

The field of UAM is undergoing rapid development, with the potential to revolutionize urban transportation. The concept of eVTOLs/UAVs has the

capacity to transform intra-city transportation. The development of a robust network of vertiports, or specific infrastructure hubs that support eVTOL/UAV operations, is essential for the realization of UAM (Daskilewicz et al., 2018; Peng et al., 2022; Wang et al., 2022; Willey & Salmon, 2021; Wu & Zhang, 2021; Yedavalli & Cohen, 2022; Zelinski, 2020). However, integrating these hubs into existing airport ecosystems poses a complex challenge, requiring a balance between operational demands and spatial constraints (Dulchinos et al., 2022).

The main difficulty is finding space for vertiports in airports. Airports are confronted with significant challenges, including limited space and incompatible land use, which impede the ability to expand in a manner that meets the growing demand for efficient, effective, and safe operations among existing taxiways, runways, and supporting infrastructure (Forsyth, 2007; Gelhausen et al., 2013; Janic, 2016). In order to achieve a balance between optimizing operational efficiency and minimizing the enlargement of the area in question, a sophisticated approach to integration is required. Failure to achieve this situation risks jeopardizing the smooth flow of existing airport operations and compromising safety.

Another significant challenge is ensuring the safety of both traditional aircraft and eVTOL/UAV. The location of vertiports must be carefully considered to reduce the risk of collisions in the constantly changing and frequently congested airspace around airports (Schweiger & Preis, 2022). Achieving a harmonious balance between the unique operational needs of eVTOLs/UAVs and the established air traffic patterns of traditional aircraft is essential for upholding the integrity of the airspace and safety. The high volume of airport operations, coupled with the low-altitude nature of vertiport flights, creates a heightened risk of collision within the airport environment (Pothana et al., 2023). This is especially concerning for vertiports located in close proximity to runways, as the potential for conflict between vertiport and traditional aircraft is significantly increased.

# 4. Solutions to Challenges in Integrating Vertiports into Existing Airport

The preceding discussion highlighted the intricate difficulties associated with integrating vertiports into the existing airport environments. While operational demands and constraints present significant challenges, the transformative potential of UAM necessitates a proactive approach to addressing them. This section examines potential solutions and strategies for navigating these challenges, paving the way for a seamless and successful integration of vertiports into the airport.

## 4.1. Remote Vertiport Networks

The establishment of dedicated vertiport hubs outside the immediate airport vicinity presents a promising solution to mitigate congestion and enhance accessibility for both passengers and cargo (Peksa et al., 2023). Strategically positioned near major transportation hubs or densely populated areas, these vertiports could serve as critical nodes within the broader transportation network (Kim et al., 2023). By connecting to airports via high-speed transit links, these remote vertiports would significantly reduce the pressure on central airport infrastructure. This connectivity ensures that travelers have various transportation options to reach these remote vertiports from any point within the transportation network. Particularly in metropolitan areas plagued by congested traffic, these remote vertiports provide a rapid and efficient alternative for reaching airports, bypassing the challenges of urban traffic congestion. This accessibility feature not only enhances the overall efficiency of transportation but also provides travelers with greater flexibility and convenience in reaching their destinations.

## 4.2. Geofencing Technology

Establishing dynamic buffer zones through the application of geofencing technology presents a promising solution to potential conflicts with existing infrastructure, particularly in the vicinity of airports and vertiports. Geofencing technology involves the creation of virtual boundaries within specific geographical areas to effectively manage and regulate the navigation of autonomous eVTOLs/UAVs (Hosseinzadeh, 2021; Stevens & Atkins, 2020; Yılmaz, & Ulvi, 2022). This approach serves as a secure detect-and-avoid alternative to mechanisms, redirecting autonomous eVTOLs/UAVs upon approaching predefined altitude or lateral boundaries (Stevens et al., 2015). The adaptable perimeters surrounding vertiports and runways can dynamically adjust their size and configuration in response to realtime air traffic conditions. This capability ensures the secure separation of vertiport operations from conventional aircraft movements, thereby minimizing the risk of mid-air collisions.

## 4.3. Dedicated Airspace Corridors

Integrating eVTOLs/UAVs into existing airspace requires creating dedicated airspace corridors, which is essential for their safe and efficient operation (Al-Rubaye et al., 2023). Aviation stakeholders, including airport authorities, air traffic control, and regulatory bodies, need to work together to define specific routes for eVTOLs/UAVs. This approach reduces conflicts with traditional aircraft and other eVTOLs/UAVs by keeping their traffic separate, which improves safety and efficiency (Pradeep, 2019). Dedicated corridors help manage eVTOL/UAV traffic better and support the integration of advanced Air Traffic Management (ATM) systems, strengthening the UAM framework.

## 4.4. Advanced Collision Avoidance Systems

Airborne collision avoidance systems are crucial onboard safety tools designed to prevent aircraft from colliding, especially when air traffic control systems fail. These systems work best at lower altitudes (Smith et al., 2020). Specifically, an algorithm for low-altitude collision avoidance helps keep small aircraft safe when flying close to the ground (Lin & Wu, 2011). With the rise in air traffic and the added pressure from eVTOLs/UAVs at airports, these systems are more important than ever. As air traffic becomes more complex with the addition of eVTOL/UAV, new collision avoidance systems need to be developed. These advanced systems must be designed to handle the unique flying patterns of eVTOL/UAV, which often operate in crowded urban areas and near airports. By using these next-generation collision avoidance technologies, we can greatly enhance safety and reduce the risk of mid-air collisions in busy airspace (Sanches et al., 2020). Implementing advanced collision avoidance systems for eVTOL/UAV is essential (Alturbeh & Whidborne, 2020; Panchal et al., 2023). These systems will help manage the increased traffic and ensure safe and efficient airspace operations.

## 4.5. Dynamic Airspace Management

Dynamic airspace management is essential for optimizing the increasingly complex dynamics of eVTOL/UAV operations in airports. One notable strategy, Collaborative Decision-Making (CDM), has been demonstrated to generate substantial benefits for all stakeholders involved in airport operations (Auerbach & Koch, 2007). This methodology enhances the efficiency of air traffic flow management, resulting in more effective sequencing of take-offs and landings (Almeida et al., 2016). Furthermore, CDM plays a pivotal role in increasing both airfield and airspace capacity, optimizing the use of resources, and refining overall ATM strategies (Nikulin, 2018).

The integration of eVTOL/UAV into airport operations necessitates a robust framework of collaborative decision-making among airport authorities, UAM operators, and air traffic control bodies. This collaborative framework is crucial for developing and implementing effective and efficient ATM strategies (Shmelova et al., 2021). Enhancing this process involves leveraging advanced information and communication technologies to eliminate communication barriers, effectively elicit and represent knowledge, and automate decision-making processes (Karacapilidis, 2000). Moreover, the adoption of these technologies facilitates real-time data sharing and dynamic adaptation to changing conditions, further improving coordination and decision-making.

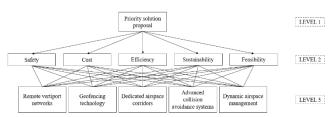
Incorporating real-time data, a dynamic air management model addresses challenges at congested airports, reconciling flight demand with limited airspace while optimizing capacity and minimizing delays (Cheng et al., 2010; Lanshou & Fuqing, 2010), including those potentially associated with vertiport operations. At the core of this concept lies the ability to reconfigure airspace boundaries and dedicated corridors based on live traffic conditions. Flexible, data-driven systems can be employed to dynamically adjust airspace sectors, accommodating fluctuations in traffic density and optimizing flight paths for airport aircraft (Gerdes et al., 2018).

#### 5. Methodology

Analytic Hierarchy Process (AHP), a multi-criteria decision making technique was used in the study. AHP can be used for decision problems with large numbers of alternatives and several criteria (Abastante et al., 2019). The problem of the study focused on determining solution priorities for the integration of vertiports with airports. This problem also serves as a goal in a hierarchical structure.

The objective represents the first level of the threelevel hierarchical structure used in the study. The second level consists of criteria that contribute to the achievement of the objective. Criteria are factors that are believed to contribute to the achievement of the goal. Safety, cost, efficiency, sustainability, and feasibility are identified as evaluation criteria in this study following expert opinions. These criteria ensure a comprehensive approach that addresses essential aspects of aviation operations and infrastructure development. Safety is paramount in aviation and involves the effective management of risks associated with aviation activities (Wipf, 2020). In addition, cost is a critical evaluation criterion as it assesses the economic viability of aviation projects (Gibson et al., 2004). Efficiency is also essential, ensuring consistent performance, optimal use of resources and maximum productivity (Dmitruk & Koshevoy, 1991). Furthermore, feasibility in aviation refers to the ability to solve complex problems and implement practical solutions (Cafieri & D'Ambrosio, 2017). Finally, sustainability is crucial due to the challenges posed by climate change and global warming, which require environmentally friendly practices in the industry (Markatos & Pantelakis, 2022).

Finally, at the third level of the hierarchy are the alternatives. Following a literature review and expert evaluation, the study identified the following solution options: remote vertiport networks, geofencing technology, dedicated airspace corridors, advanced collision avoidance systems and dynamic airspace management. AHP flowchart is shown in Figure 6.



**Figure 6**. AHP flowchart of priority solution proposal for integrating vertiports into airport.

AHP is used to quantify pairwise comparisons on a scale of 1-9 as shown in Table 1 (Saaty & Vargas, 2006). The study used the opinions of 12 experts in the aviation sector.

	<u> </u>
Level of Importance and	Explanations
Definitions	Explanations

Table 1. Saaty's 1-9 scale for AHP preference.

Definitions	Explanations	
1: Equal importance.	Importance of elements are	
1. Equal importance.	equal.	
3: Weak importance.	First element is moderately	
5. Weak importance.	more important than second one	
5: Strong importance.	First element is strongly more	
5. Strong importance.	important than second one.	
	First element is very strongly	
7: Importance over the other.	more important than second	
	one.	
9: Absolute importance.	First element is extremely more	
	important than second one.	
2, 4, 6, 8: Intermediate	Intermediate values between	
values.	above mentioned values.	

#### **AHP** Application 6.

The relationship between criteria was explored using pairwise comparison matrix through AHP. The study proceeded with the normalization process observed in the implementation phases of AHP, weights were determined and the consistency ratio of the study was assessed following the calculation process. The data obtained from the expert opinions were used for pairwise comparisons, using a scale of 1-9 as a reference. Table 2 shows the comparison matrix of the decision criteria.

The next step was to construct the normalized comparison of decision criteria shown in Table 3. In the normalized comparison matrix, column sums equal to 1 indicate a correctly performed process.

The following stage of AHP is to determine priorities. By finding the priority vector, the criteria are weighted. For this process, the normalized comparison matrix is used and it is done by taking the arithmetic mean of the rows of the normalized comparison matrix. Table 4 shows the eigenvector of the decision criteria.

Decision Criteria	Safety	Cost	Efficiency	Feasibility	Sustainability
Safety	1.00	7.35	5.24	2.74	2.98
Cost	0.14	1.00	1.44	1.76	2.01
Efficiency	0.19	0.69	1.00	1.23	1.15
Feasibility	0.37	0.57	0.81	1.00	1.19
Sustainability	0.34	0.50	0.87	0.84	1.00
Total	2.03	10.11	9.37	7.56	8.34

#### Table 2. Comparison matrix of decision criteria

Decision Criteria	Safety	Cost	Efficiency	Feasibility	Sustainability
Safety	0.49	0.73	0.56	0.36	0.36
Cost	0.07	0.10	0.15	0.23	0.24
Efficiency	0.09	0.07	0.11	0.16	0.14
Feasibility	0.18	0.06	0.09	0.13	0.14
Sustainability	0.17	0.05	0.09	0.11	0.12
Total	1.00	1.00	1.00	1.00	1.00

#### Table 4. Eigenvector of decision criteria.

Decision Criteria	Eigenvector	
Safety	0.500	
Cost	0.159	
Efficiency	0.114	
Feasibility	0.120	
Sustainability	0.108	

The final step was to calculate consistency. Consistency is a crucial factor for the reliability of the study. The eigenvalue for each criterion, as shown in Table 5, was calculated by multiplying the row of the pairwise comparison matrix by the priority vector. For consistency, Consistency Ratio (CR) = Consistency Index (CI) /Random Index (RI) is compared to 0.10. The Consistency Index (CI) value was calculated using formula (1) and the  $\lambda_{max}$  value within the Consistency Index (CI) was calculated using formula (2). As the dimension n=5, the Random Index (RI) value used was 1.12. The calculated Consistency Ratio (CR) value was 0.064, indicating that the consistency ratio is less than 0.10, confirming that the results are consistent.

$$CI = \frac{\lambda_{max} - n}{n - 1}$$
(1)

$$\lambda_{max} = \frac{1}{n} \sum_{i=1}^{n} \frac{\sum_{j=1}^{n} a_{ij} w_j}{w_i} \tag{2}$$

#### Table 5. Eigenvalue of decision criteria.

Decision Criteria	Eigenvalue
Safety	2.913
Cost	0.818
Efficiency	0.590
Feasibility	0.614
Sustainability	0.554

In the continuation of the AHP application, comparison matrices per criterion for alternatives, normalized comparison matrices, and eigenvectors were calculated. Using the importance weight values derived from these calculations, the selection score for each alternative was obtained. The ranking of results is presented in Table 6.

**Table 6.** Selection score and ranking of alternatives.

Alternatives	Selection Score	Ranking
Dynamic airspace management	0.396	1
Remote vertiport networks	0.385	2
Dedicated airspace corridors	0.273	3
Geofencing technology	0.205	4
Advanced collision avoidance systems	0.137	5

## 7. Conclusion and Discussion

The design of airport vertiports for eVTOLs/UAVs presents several challenges. A literature review identified remote vertiport networks, geofencing technology, dedicated airspace corridors, advanced collision avoidance systems, and dynamic airspace management as potential solutions to these challenges. To determine the best alternative among these solutions, prioritization was carried out based on safety, cost, efficiency, feasibility, and sustainability criteria. According to the results of the study, dynamic airspace management was the highest priority solution, followed by remote vertiport networks, dedicated airspace corridors, geofencing technology, and advanced collision avoidance systems.

Dynamic airspace management facilitates the dynamic planning of airport and airspace operations. In the current CDM to minimize delays. Similar realtime data sharing systems between eVTOL/UAV operators, airport authorities, ATM, and UTM service providers would enable dynamic planning of eVTOL/UAV operations. Data shared via datalink can facilitate fully automated flights, thereby minimizing the impact of eVTOL/UAV flights on airport traffic. However, the integration of ATM/UTM is critical in this process. Integrated ATM/UTM systems enable UAM by enabling safe and efficient air taxi operations in urban environments, including airports. Given the increasing use of UAVs for various purposes, including air taxis, the UTM system aims to integrate UAVs into segregated and non-segregated airspace and address the challenges in adopting the current ATM for UTM (Ali, 2019).

Remote vertiport networks emerged as the second priority solution. Considering the complex structures of airports and the different characteristics of traditional aircraft and eVTOLs/UAVs, the positioning of vertiports with metro connections to nearby airports can be proposed as a suitable solution. This approach could also make UAM more accessible, given the high costs associated with airports. Studies have shown that UAM services to and from airports are more expensive than intra-metropolitan travel (Coppola et al., 2024). The use of these vertiports may allow airport continue without interruption. operations to Furthermore, there is no evidence to suggest that any delays will result in safety risks.

The third priority solution is the designation of dedicated airspace corridors. In the initial stages, the majority of UAM operations will be conducted under visual flight rules, whereby aircraft navigate by visual references rather than relying on instruments, predominantly in urban areas (Lascara et al., 2019). At present, routes exist for traffic flying to and from airports under visual flight rules (Tuncal & Uslu, 2021). These routes can be used by eVTOLs/UAVs flying to vertiports at airports. However, an increase in flights could create significant risks and capacity issues for traditional aircraft using visual reference routes. The design of dedicated airspace corridors to minimize interactions between eVTOLs/UAVs and traditional aircraft and reduce the impact on airport traffic is therefore crucial. Dedicated airspace corridors provide 3D airspace for closely spaced, safe flights to avoid collisions (Asslouj et al., 2023; Toratani et al., 2023). Flights in these corridors can be conducted without traditional ATC services (Vascik & Hansman, 2020). Therefore, dedicated airspace corridors are an important solution to overcome the operational challenges of integrating vertiports into airports.

The fourth priority solution for integrating vertiports into airports is geofencing technology. This technology can impose temporal and spatial restrictions on the operation of vertiports at airports (Stevens & Atkins, 2020). The integration of geofencing technology facilitates the adaptation of vertiports to existing airport infrastructure. Particularly at busy airports, this technology can be used to protect take-off and landing routes for conventional aircraft by creating no-fly zones. Furthermore, dynamic planning can regulate flights to vertiports (Zhu & Wei, 2016) and manage flights with virtual boundaries (Hosseinzadeh, 2021), providing a safe alternative to detect-and-avoid systems (Stevens et al., 2015). Therefore, the use of

geofencing technology is considered a critical step in the process of integrating vertiports into airports.

The final priority in the solution ranking is advanced collision avoidance systems. This system plays a critical role in ensuring flight safety for both traditional aircraft and eVTOLs/UAVs. One of the main challenges in integrating vertiports into airports is flight safety. The landing phase of airport operations poses significant risks to aircraft (Kong et al., 2022; Wang et al., 2020). Any safety violation during this phase can lead to accidents. Advanced collision avoidance systems can provide situational awareness to pilots by monitoring airport flights.

In conclusion, the integration of vertiports into existing airports for eVTOL/UAV operations, while posing significant challenges, is both feasible and promising with the implementation of prioritized solutions such as dynamic airspace management, remote vertiport networks, dedicated airspace corridors, geofencing technology, and advanced collision avoidance systems. In addition, Artificial Intelligence (AI) technologies play a crucial role in enhancing ATM/UTM, providing advanced capabilities to manage complex airspace and ensure safe and efficient operations around airports. It is recommended that future studies focus on the integration of ATM/UTM and the application of AI. Ongoing collaboration between UAM stakeholders, including airport authorities, air navigation service providers, regulators, and eVTOL/UAV manufacturers, is essential to develop comprehensive and effective integration strategies. By recognizing the challenges, embracing innovative solutions, and prioritizing research and collaboration, the integration of vertiports into airports can revolutionize urban mobility, providing safer, faster, and more sustainable transport options for all.

## **Author Contributions**

The study is single-authored. The author confirms sole responsibility for the conception of the study, the presented results, and the preparation of the manuscript.

## **Conflicts of Interest**

There are no conflicts of interest in any part of the research paper.

## Statement of Research and Publication Ethics

For this type of study formal consent is not required.

## References

- Abastante, F., Corrente, S., Greco, S., Ishizaka, A., & Lami,
  I. (2019). A new parsimonious AHP methodology:
  Assigning priorities to many objects by comparing pairwise few reference objects. *Expert Systems with Applications*, 127, 109–120. https://doi.org/10.1016/j.eswa.2019.02.036
- Abeyratne, D. R., & Abeyratne, R. (2014). The airport business. In *Law and Regulation of Aerodromes*. 145– 167).
- Ackerman, E., Cass, S., Dumiak, M., & Gallucci, M. (2021). Transportation: How safe are eVTOLs? Extremely safe—say manufacturers: News. *IEEE Spectrum*, 58(11), 6–13.
- Afrin, T., & Yodo, N. (2020). A survey of road traffic congestion measures towards a sustainable and resilient transportation system. *Sustainability*, 12(11), 4660. https://doi.org/10.3390/su12114660
- Ahn, B., & Hwang, H. (2022). Design criteria and accommodating capacity analysis of vertiports for urban air mobility and its application at Gimpo Airport in Korea. *Applied Sciences*, 12(12), 6077. https://doi.org/10.3390/app12126077
- Ahrenhold, N., Pohling, O., & Schier-Morgenthal, S. (2021). Impact of air taxis on air traffic in the vicinity of airports. *Infrastructures*, *6*(10), 140. https://doi.org/10.3390/infrastructures6100140
- Ali, B. S. (2019). Traffic management for drones flying in the city. *International Journal of Critical Infrastructure Protection, 26,* 100310.
- Almeida, C., Li, W., Meinerz, G., & Li, L. (2016). Satisficing game approach to collaborative decision making including airport management. *IEEE Transactions on Intelligent Transportation Systems*, 17, 2262–2271. https://doi.org/10.1109/TITS.2016.2516444
- Al-Rubaye, S., Tsourdos, A., & Namuduri, K. (2023). Advanced air mobility operation and infrastructure for sustainable connected eVTOL vehicle. *Drones*, 7(5), 319. https://doi.org/10.3390/drones7050319
- Alturbeh, H., & Whidborne, J. (2020). Visual flight rulesbased collision avoidance systems for UAV flying in civil aerospace. *Robotics*, 9(1), 9. https://doi.org/10.3390/robotics9010009
- Asslouj, A., Atkins, E., & Rastgoftar, H. (2023). Can a Laplace PDE define air corridors through lowaltitude airspace? 2023 International Conference on Unmanned Aircraft Systems (ICUAS), 1–8. https://doi.org/10.1109/ICUAS57906.2023.10180409
- Auerbach, S., & Koch, B. (2007). Cooperative approaches to managing air traffic efficiently—the airline perspective. *Journal of Air Transport Management*, 13, 37–44.

https://doi.org/10.1016/j.jairtraman.2006.10.005

Australia CASA. (2023). Advisory circular AC 139.V-01v1.0: Guidance for vertiport design, D23/134615. Retrieved from https://www.casa.gov.au/sites/default/files/2023-

Turkish Journal of Unmanned Aerial Vehicles

07/advisory-circular-139.v-01-guidance-vertiport-design.pdf

- Brunelli, M., Ditta, C. C., & Postorino, M. N. (2023). New infrastructures for urban air mobility systems: A systematic review on vertiport location and capacity. *Journal of Air Transport Management, 112,* 102460. https://doi.org/10.1016/j.jairtraman.2023.102460
- Cafieri, S., & D'Ambrosio, C. (2017). Feasibility pump for aircraft deconfliction with speed regulation. *Journal of Global Optimization*, 71, 501–515. https://doi.org/10.1007/s10898-017-0560-7
- Caulfield, B., Bailey, D., & Mullarkey, S. (2013). Using data envelopment analysis as a public transport project appraisal tool. *Transport Policy*, 29, 74–85. https://doi.org/10.1016/j.tranpol.2013.04.006
- Chang, Y., Shao, P., & Chen, H. (2015). Performance evaluation of airport safety management systems in Taiwan. *Safety Science*, 75, 72–86. https://doi.org/10.1016/j.ssci.2014.12.006
- Cheng, P., & Geng, R. (2010). Dynamic airspace management—Models and algorithms. *Air Traffic Control.*
- Cheng, V. H. (2004). Surface operation automation research for airport tower and flight deck automation. In *Proceedings*. *The 7th International IEEE Conference on Intelligent Transportation Systems (IEEE Cat.* No. 04TH8749, 607–612. https://doi.org/10.1109/ITSC.2004.1398970
- Cizrelioğulları, M. N., Barut, P., & Imanov, T. (2022). Future air transportation ramification: Urban air mobility (UAM) concept. *Prizren Social Science Journal*, 6(2), 24–31.
- Clarke, M., Smart, J., Botero, E. M., Maier, W., & Alonso, J. J. (2019). Strategies for posing a well-defined problem for urban air mobility vehicles. In *AIAA Scitech* 2019 Forum, 0818. https://doi.org/10.2514/6.2019-0818
- Coppola, P., De Fabiis, F., & Silvestri, F. (2024). Urban air mobility (UAM): Airport shuttles or city-taxis? *Transport Policy*, 150, 24–34.
- Daskilewicz, M., German, B., Warren, M., Garrow, L., Boddupalli, S., & Douthat, T. (2018). Progress in vertiport placement and estimating aircraft range requirements for eVTOL daily commuting. 2018 Aviation Technology, Integration, and Operations Conference. https://doi.org/10.2514/6.2018-2884
- Dmitruk, A., & Koshevoy, G. (1991). On the existence of a technical efficiency criterion. *Journal of Economic Theory*, 55, 121–144. https://doi.org/10.1016/0022-0531(91)90061-7
- Dulchinos, V., Wood, R. D., Farrahi, A., Mogford, R., Shyr, M., & Ghatas, R. (2022). Design and analysis of corridors for UAM operations. In 2022 IEEE/AIAA 41st Digital Avionics Systems Conference (DASC), pp. 1–10.

https://doi.org/10.1109/DASC55683.2022.9925820

Eissfeldt, H. (2020). Sustainable urban air mobility supported with participatory noise sensing.

*Sustainability,* 12(8), https://doi.org/10.3390/su12083320

Ellis, K. K., Prinzel, L. J., Davies, M. D., Homola, J., Glaab, L., Krois, P., et al. (2023). An in-time aviation safety management system (IASMS) concept of operations for vertiport design and operations. In AIAA AVIATION 2023 Forum, 3965. https://doi.org/10.2514/6.2023-3965

3320.

- European Union Safety Agency. (2022). Prototype technical specifications for the design of VFR vertiports for operation with manned VTOL-capable aircraft certified in the enhanced category. Retrieved from https://www.easa.europa.eu/documentlibrary/general-publications/prototype-technicaldesignspecifications-vertiports
- Forsyth, P. (2007). The impacts of emerging aviation trends on airport infrastructure. *Journal of Air Transport Management*, 13, 45–52. https://doi.org/10.1016/j.jairtraman.2006.10.004
- Future Travel Experience. (2022). Mobility. Retrieved from https://www.futuretravelexperience.com/2022/08/vp orts-to-build-and-operate-vertiport-hub-at-saopaulo-international-airport/
- Gelhausen, M., Berster, P., & Wilken, D. (2013). Do airport capacity constraints have a serious impact on the future development of air traffic? *Journal of Air Transport Management*, 28, 3–13. https://doi.org/10.1016/j.jairtraman.2012.12.004
- Gerdes, I., Temme, A., & Schultz, M. (2018). Dynamic airspace sectorisation for flight-centric operations. *Transportation Research Part C: Emerging Technologies*, 95, 460–480. https://doi.org/10.1016/j.trc.2018.07.032
- Gibson, W., & Morrell, P. (2004). Theory and practice in aircraft financial evaluation. *Journal of Air Transport Management*, 10, 427–433. https://doi.org/10.1016/j.jairtraman.2004.07.002
- Gillis, D., Petri, M., Pratelli, A., Semanjski, I., & Semanjski, S. (2021). Urban air mobility: A state of art analysis. In Computational Science and Its Applications–ICCSA 2021: 21st International Conference, Cagliari, Italy, September 13–16, 2021, Proceedings, Part II, 411–425. Springer International Publishing.
- Groupe ADP. (n.d.). Innovation. Retrieved from https://presse.groupeadp.fr/first-vertiportpontoise/?lang=en
- Guida, R., Bertolino, A. C., De Martin, A., Raviola, A., Jacazio, G., & Sorli, M. (2023). On the effects of strain wave gear kinematic errors on the behavior of an electro-mechanical flight control actuator for eVTOL aircrafts. *Materials Research Proceedings*, 26, 207–212. https://doi.org/10.21741/9781644902431-34
- Hosseinzadeh, M. (2021). UAV geofencing: Navigation of UVAs in constrained environments. In *Unmanned Aerial Systems*, 567–594. Academic Press. https://doi.org/10.1016/B978-0-12-820276-0.00029-7
- Jain, S., Jain, S. S., & Jain, G. V. (2018). An operational analysis and congestion estimation of urban bus

route based on ITS. *Civil Engineering Research Journal*, 3(2), 555610.

https://doi.org/10.19080/CERJ.2018.03.555610

- Janic, M. (2000). An assessment of risk and safety in civil aviation. *Journal of Air Transport Management*, *6*, 43– 50. https://doi.org/10.1016/S0969-6997(99)00021-6
- Janic, M. (2016). Analyzing, modeling, and assessing the performances of land use by airports. *International Journal of Sustainable Transportation*, *10*, 683–702. https://doi.org/10.1080/15568318.2015.1104566
- Jin, Z., Ng, K. K., Zhang, C., Wu, L., & Li, A. (2024). Integrated optimization of strategic planning and service operations for urban air mobility systems. *Transportation Research Part A: Policy and Practice*, 183, 104059.
- Karacapilidis, N. (2000). Integrating new information and communication technologies in a group decision support system. *International Transactions in Operational Research*, 7, 487–507. https://doi.org/10.1016/S0969-6016(00)00028-9
- Kim, W., Park, J., Yu, J. W., & Ko, J. (2023). A study on the criterions affecting UAM vertiport location based on user-oriented perspectives. *Journal of Korean Society of Transportation*, 41(2), 212–225.
- Kleinbekman, I. C., Mitici, M. A., & Wei, P. (2018). eVTOL arrival sequencing and scheduling for on-demand urban air mobility. In 2018 IEEE/AIAA 37th Digital Avionics Systems Conference (DASC), 1–7. IEEE. https://doi.org/10.1109/DASC.2018.8569645
- Kong, Y., Zhang, X., & Mahadevan, S. (2022). Bayesian deep learning for aircraft hard landing safety assessment. *IEEE Transactions on Intelligent Transportation Systems*, 23(10), 17062–17076.
- Koscak, P., Jencova, E., Galanda, J., & Liptakova, D. (2019). Airports SMS penetration with occupational health protection. 2019 New Trends in Aviation Development (NTAD), 96–101. https://doi.org/10.1109/NTAD.2019.8875592
- Lanshou, H., & Fuqing, D. (2010). Dynamic air route management based on flight demand. In 2010 Second International Conference on Computer and Network Technology (pp. 426–429). IEEE. https://doi.org/10.1109/ICCNT.2010.79
- Lascara, B., Lacher, A., DeGarmo, M., Maroney, D., Niles, R., & Vempati, L. (2019). Urban air mobility airspace integration concepts: Operational concepts and exploration approaches. *MITRE CORP MCLEAN VA MCLEAN*. Retrieved from https://apps.dtic.mil/sti/pdfs/AD1107997.pdf
- Lin, C., & Wu, Y. (2011). Collision avoidance solution for low-altitude flights. Proceedings of the Institution of Mechanical Engineers, Part G: Journal of Aerospace Engineering, 225, 779–790. https://doi.org/10.1177/0954410011399211
- Lombaerts, T., Kaneshige, J., Schuet, S., Aponso, B. L., Shish, K. H., & Hardy, G. (2020). Dynamic inversionbased full envelope flight control for an eVTOL vehicle using a unified framework. In *AIAA Scitech*

2020 Forum (p. 1619). https://doi.org/10.2514/6.2020-1619

- Markatos, D. N., & Pantelakis, S. G. (2022). Assessment of the impact of material selection on aviation sustainability, from a circular economy perspective. *Aerospace*, 9(2), 52.
- McQueen, B. (2021). Unsettled issues concerning urban air mobility infrastructure (No. EPR2021025). *SAE Technical Paper*. Retrieved from https://saemobilus.sae.org/content/EPR2021025/
- Michael, A. P., & Meyers, P. E. (2022). Engineering brief no. 105, vertiport design. Memorandum, Airport Engineering Division, AAS-100, Federal Aviation Administration. Retrieved from https://www.faa.gov/sites/faa.gov/files/eb-105vertiports.pdf
- Mudumba, S. V., Chao, H., Maheshwari, A., DeLaurentis,
  D. A., & Crossley, W. A. (2021). Modeling CO2 emissions from trips using urban air mobility and emerging automobile technologies. *Transportation Research Record*, 2675(9), 1224–1237. https://doi.org/10.1177/03611981211006439
- Nikulin, A. (2018). The system of collaborative decision making as an effective tool for the organization of the airport operation in peak loads. *Civil Aviation High Technologies.* https://doi.org/10.26467/2079-0619-2018-21-5-43-55
- Panchal, I., Armanini, S., & Metz, I. (2023). Validation of collision detection and avoidance methods for urban air mobility through simulation. *ArXiv*, *abs*/2311.18047.

https://doi.org/10.48550/arXiv.2311.18047

- Park, H., Sison, F., Mendez, B., Marchetti, M., & Anaya, G. (2020). Conceptual design of vertiport and UAM corridor. San Jose State University. Retrieved from https://vsgc.odu.edu/acrpdesigncompetition/wpcontent/uploads/sites/3/2021/06/2021-ACRP-Design-Competition\_1st\_Operation.pdf
- Peksa, M., Dandl, F., & Bogenberger, K. (2023). Hierarchical vertiport network for an urban air mobility system: Munich metropolitan area case study. 2023 IEEE/AIAA 42nd Digital Avionics Systems Conference (DASC), 1–6. https://doi.org/10.1109/DASC58513.2023.10311154
- Peng, X., Bulusu, V., & Sengupta, R. (2022). Hierarchical vertiport network design for on-demand multimodal urban air mobility. In 2022 IEEE/AIAA 41st Digital Avionics Systems Conference (DASC) 1–8. IEEE. https://doi.org/10.1109/DASC55683.2022.9925782
- Pothana, P., Joy, J., Snyder, P., & Vidhyadharan, S. (2023).
  UAS air-risk assessment in and around airports. In 2023 Integrated Communication, Navigation and Surveillance Conference (ICNS). 1–11.
  https://doi.org/10.1109/ICNS58246.2023.10124319
- Pradeep, P. (2019). Arrival management for eVTOL aircraft in on-demand urban air mobility. *Aerospace Engineering*. Retrieved from https://dr.lib.iastate.edu/handle/20.500.12876/31259

- Pradeep, P., & Wei, P. (2018). Energy efficient arrival with RTA constraint for urban eVTOL operations. In 2018 AIAA Aerospace Sciences Meeting.
- Preis, L. (2021). Quick sizing, throughput estimating and layout planning for VTOL aerodromes: A methodology for vertiport design. In *AIAA Aviation* 2021 Forum (p. 2372). https://doi.org/10.2514/6.2021-2372
- Preis, L. (2023). Estimating vertiport passenger throughput capacity for prominent eVTOL designs. *CEAS Aeronautical Journal*, 1–16.
- Preis, L., & Hornung, M. (2022). Vertiport operations modeling, agent-based simulation and parameter value specification. *Electronics*, *11*(7), 1071. https://doi.org/10.3390/electronics11071071
- Preis, L., & Vazquez, M. H. (2022). Vertiport throughput capacity under constraints caused by vehicle design, regulations and operations. In *Delft International Conference on Urban Air-Mobility (DICUAM)*. Retrieved from http://cdn.aanmelderusercontent.nl/i/doc/8fa60b7fcf a71ea900ce2bea2037a151
- Qu, W., Xu, C., Tan, X., Tang, A., He, H., & Liao, X. (2023). Preliminary concept of urban air mobility traffic rules. *Drones*, 7(1), 54. https://doi.org/10.3390/drones7010054
- Raigoza, K., Chadwick, A., & Kishore, C. (2022). Electric vertical take-off and landing (eVTOL) vehicle reliability and safety analysis. In ASME International Mechanical Engineering Congress and Exposition. 86717, V009T14A036. American Society of Mechanical Engineers. https://doi.org/10.1115/IMECE2022-97038
- Rimjha, M., & Trani, A. (2021). Urban air mobility: Factors affecting vertiport capacity. In 2021 Integrated Communications Navigation and Surveillance Conference (ICNS). 1–14. https://doi.org/10.1109/ICNS52807.2021.9441631
- Rothfeld, R., Fu, M., Balać, M., & Antoniou, C. (2021). Potential urban air mobility travel time savings: An exploratory analysis of Munich, Paris, and San Francisco. *Sustainability*, 13(4), 2217. https://doi.org/10.3390/su13042217
- Saaty, T. L., & Vargas, L. G. (2006). *Decision making with the analytic network process*. Springer Science+Business Media, LLC.
- Sanches, M. P., Faria, R. A. P., & Cunha, S. R. (2020). Visual flight rules-based collision avoidance system for VTOL UAV. In 2020 5th International Conference on Robotics and Automation Engineering (ICRAE). https://doi.org/10.1109/ICRAE50850.2020.93108
- Schweiger, K., & Preis, L. (2022). Urban air mobility: Systematic review of scientific publications and regulations for vertiport design and operations. *Drones*, 6(7), 179. https://doi.org/10.3390/drones6070179
- Scott, B. I. (2022). Vertiports: Ready for takeoff... and landing. *Journal of Air Law and Commerce*, *87*, 503.

- Shmelova, T., Sikirda, Y., Yatsko, M., & Kasatkin, M. (2021). Synthesis of the collaborative decisionmaking models for the remote pilot during flight emergency. In 2021 IEEE 6th International Conference on Actual Problems of Unmanned Aerial Vehicles Development (APUAVD). 66–70. https://doi.org/10.1109/APUAVD53804.2021.9615175
- Smith, M., Strohmeier, M., Lenders, V., & Martinovic, I. (2020). Understanding realistic attacks on airborne collision avoidance systems. *Journal of Transportation Security*, 15, 87–118. https://doi.org/10.1007/s12198-021-00238-2
- Song, K., Yeo, H., & Moon, J. H. (2021). Approach control concepts and optimal vertiport airspace design for urban air mobility (UAM) operation. *International Journal of Aeronautical and Space Sciences*, 22, 982–994.
- Sridhar, B., Grabbe, S., & Mukherjee, A. (2008). Modeling and optimization in traffic flow management. *Proceedings of the IEEE, 96,* 2060–2080. https://doi.org/10.1109/JPROC.2008.2006141
- Stevens, M. N., Coloe, B., & Atkins, E. M. (2015). Platformindependent geofencing for low altitude UAS operations. In 15th AIAA Aviation Technology, Integration, and Operations Conference, 3329. https://doi.org/10.2514/6.2015-3329
- Stevens, M., & Atkins, E. (2020). Geofence definition and deconfliction for UAS traffic management. *IEEE Transactions on Intelligent Transportation Systems*, 22(9), 5880–5889.
- Taylor, M., Saldanli, A., & Park, A. (2020). Design of a vertiport design tool. In 2020 Integrated Communications Navigation and Surveillance Conference (ICNS).
  2A2-1. https://doi.org/10.1109/ICNS50378.2020.9222989
- Thu, Z. W., Kim, D., Lee, J., Won, W. J., Lee, H. J., Ywet, N. L., Maw, A. A., & Lee, J. W. (2022). Multivehicle point-to-point network problem formulation for UAM operation management used with dynamic scheduling. *Applied Sciences*, 12(22), 11858. https://doi.org/10.3390/app122211858
- Tomaszewska, J., Krzysiak, P., Zieja, M., & Woch, M. (2018). Statistical analysis of ground-related incidents at airports. *Journal of KONES*, 25, 467–472. https://doi.org/10.5604/01.3001.0012.4369
- Toratani, D., Hirabayashi, H., Senoguchi, A., & Otsuyama, T. (2023). Study on urban air mobility corridor design in the vicinity of airports. In 2023 *IEEE/AIAA 42nd Digital Avionics Systems Conference (DASC)*. 1–7. https://doi.org/10.1109/DASC58513.2023.10311283
- Tuncal, A., & Uslu, S. (2021). Kentsel hava hareketliliği kavramının gelişiminde iki önemli faktör: ATM ve toplum. *Karamanoğlu Mehmetbey Üniversitesi Sosyal ve Ekonomik Araştırmalar Dergisi*, 23(41), 564–577.
- Unverricht, J., Buck, B. K., Petty, B., Chancey, E. T., Politowicz, M. S., & Glaab, L. J. (2024). Vertiport management from simulation to flight: Continued human factors assessment of vertiport operations. In

AIAA SCITECH 2024 Forum. 0526. https://doi.org/10.2514/6.2024-0526

- Vascik, P. D., & Hansman, R. J. (2019). Development of vertiport capacity envelopes and analysis of their sensitivity to topological and operational factors. In *AIAA Scitech 2019 Forum.* 0526. https://doi.org/10.2514/6.2019-0526
- Vascik, P. D., & Hansman, R. J. (2020). Allocation of airspace cutouts to enable procedurally separated small aircraft operations in terminal areas. In AIAA AVIATION 2020 FORUM. 2905.
- Vitale, C. (2023). Eve and Kookiejar set to advance vertiport operations in Dubai. Retrieved from https://www.airport-technology.com/news/eve-andkookiejar-set-to-advance-vertiport-operations-indubai/?cf-view
- Volocopter. (2022). Newsroom. Retrieved from https://www.volocopter.com/en/newsroom/italysfirst-vertiport-deployed-at-fiumicino-airport
- Wang, K., Jacquillat, A., & Vaze, V. (2022). Vertiport planning for urban aerial mobility: An adaptive discretization approach. *Manufacturing & Service Operations Management*, 24, 3215–3235. https://doi.org/10.1287/msom.2022.1148
- Wang, X., Sang, Y., & Zhou, G. (2020). Combining stable inversion and H∞ synthesis for trajectory tracking and disturbance rejection control of civil aircraft auto landing. *Applied Sciences*, 10(4), 1224.
- Willey, L., & Salmon, J. (2021). A method for urban air mobility network design using hub location and subgraph isomorphism. *Transportation Research Part C: Emerging Technologies*, 125, 102997. https://doi.org/10.1016/j.trc.2021.102997
- Wipf, H. (2020). Safety versus security in aviation. In *The Coupling of Safety and Security: Exploring Interrelations in Theory and Practice.* 29–41.
- Wu, Z., & Zhang, Y. (2021). Integrated network design and demand forecast for on-demand urban air mobility. *Engineering*, 7(4), 473–487. https://doi.org/10.1016/j.eng.2020.11.007
- Xie, Y., Shortle, J., & Donohue, G. (2004). Airport terminalapproach safety and capacity analysis using an agent-based model. In *Proceedings of the 2004 Winter Simulation Conference*, 2004. 2, 1349–1357.
- Yang, X., & Wei, P. (2021). Autonomous free flight operations in urban air mobility with computational guidance and collision avoidance. *IEEE Transactions* on Intelligent Transportation Systems, 22, 5962–5975. https://doi.org/10.1109/TITS.2020.3048360

- Yang, X., Deng, L., Liu, J., Wei, P., & Li, H. (2020). Multiagent autonomous operations in urban air mobility with communication constraints. In *AIAA Scitech* 2020 Forum (p. 1839). https://doi.org/10.2514/6.2020-1839
- Ye, S., Wan, Z., Zeng, L., Li, C., & Zhang, Y. (2020). A vision-based navigation method for eVTOL final approach in urban air mobility (UAM). In 2020 4th CAA International Conference on Vehicular Control and Intelligence (CVCI). 645–649. https://doi.org/10.1109/CVCI51460.2020.9338487
- Yedavalli, P. (2021). Designing and simulating urban air mobility vertiport networks under land use constraints (No. TRBAM-21-00693). Retrieved from https://trid.trb.org/view/1759451
- Yedavalli, P., & Cohen, A. (2022). Planning land use constrained networks of urban air mobility infrastructure in the San Francisco Bay Area. *Transportation Research Record*, 2676, 106–116. https://doi.org/10.1177/03611981221076839
- Yılmaz, A., & Ulvi, H. (2022). Kentsel hava sahasında insansız hava aracı sistemleri trafik yönetimi için verilmesi gereken hizmetler ve kullanılabilecek bazı teknolojiler. *Türkiye İnsansız Hava Araçları Dergisi*, 4(1), 8–18.
- Zanin, M., & Lillo, F. (2013). Modelling the air transport with complex networks: A short review. *The European Physical Journal Special Topics*, 215, 5–21. https://doi.org/10.1140/epjst/e2013-01711-9
- Zelinski, S. (2020). Operational analysis of vertiport surface topology. In 2020 AIAA/IEEE 39th Digital Avionics Systems Conference (DASC). 1–10. https://doi.org/10.1109/DASC50938.2020.9256794
- Zhang, H., Fei, Y., Li, J., Li, B., & Liu, H. (2022). Method of vertiport capacity assessment based on queuing theory of unmanned aerial vehicles. *Sustainability*, *15*(1), 709.
- Zhang, X. (2019). Operation and cohesion strategy of hub airport ground based on the background of multi-terminal areas. In *IOP Conference Series: Earth and Environmental Science*. 330 (2), 022128. IOP Publishing. https://doi.org/10.1088/1755-1315/330/2/022128
- Zhu, G., & Wei, P. (2016). Low-altitude UAS traffic coordination with dynamic geofencing. In 16th AIAA Aviation Technology, Integration, and Operations Conference.



© Author(s) 2024. This work is distributed under https://creativecommons.org/licenses/by-sa/4.0/