

International Journal of Innovative Research and Reviews ISSN: 2636-8919

Website: www.injirr.com doi:

Research paper, Short communication, Review, Technical paper



RESEARCH ARTICLE

# Oltu clay deposits (Erzurum, NE Turkey) and their possible usage areas

Ekrem KALKAN<sup>1,\*</sup>

<sup>1</sup> Ataturk University. Oltu Faculty of Earth Sciences Department of Geological Engineering Applied Geology Division, Erzurum, TURKEY.

\*Corresponding author E-mail: ekalkan@atauni.edu.tr

#### HIGHLIGHTS

> Clay deposits are developed in two clastic-evaporitic sedimentary sequence.

> Clay deposits are defined as highly compressible inorganic silt and organic clays.

> Oltu clay deposits are suitable for utilization in geotechnical applications and clay-related industries.

ARTICLE INFO	ABSTRACT
A R T I C L E I N F O Received : 06.14.2018 Accepted : 06.30.2018 Published : 07.15.2018 <i>Keywords:</i> <i>Clay deposits,</i> <i>Engineering properties,</i> <i>Utilization of clay,</i> <i>Clay industry.</i>	<ul> <li><u>A B S T R A C T</u></li> <li>Oltu clay deposits known Oligocene-Miocene Formations in the Oltu-Narman Basin (NE Erzurum, Turkey) are concentrated in two different stratigraphic horizons namely the Late Oligocene and the Early Miocene sequences. Clay minerals originated by the alteration of Eocene calcalkaline island-arc volcanic, preferably from pyroclastics (trachyte and andesite flow) which form the basement. In this study, these clay deposits have been studied for chemical, mineralogy, and physical properties to decide the most proper industrial use. The industrial significance of the clay deposits depends on the type and the chemical properties of minerals (montmorillonite) in different layers. Physical, mineralogical, and chemical properties of this clay deposits are convenient to use in constructing barriers, filtering layers, and</li> </ul>
	liners in landfills. Some industrial areas are suitable for use of kaolinite and serpentine clay group such as the ceramics and related refractory. Paligorskite and sepiolite group clay mineral are utilized in drilling applications. Mica group clay materials are suitable for manufacture of kiln wares and in red or firing pottery products.

Contents	
1. Introduction	
2. Experimental Study	
2.1. Materials	
2.2. Methods	
3. Results and Discussion	
3.1. Chemical and mineralogical properties	
3.2. Engineering properties	
3.3. Possible utilization	
4. Conclusions	
References	

# 1. Introduction

On the basis of stratigraphic data, clay sediments represent about 50% of volume of known sedimentary lithosphere [1]. Clay deposits, i.e. residual or hydrothermal argillaceous accumulations, plastic clays and loams of all possible mineral or organic-mineral compositions and semi-plastic or nonplastic clay stones, shales and slates are often accompanied by other important raw materials. Conversely, clay raw materials accompany coal seams, ore deposits or other industrial materials [2]. Clay deposits are principally composed of fine

Cite this article Kalkan E. Oltu clay deposits (Erzurum, NE Turkey) and their possible usage areas. International Journal of Innovative Research and Reviews (INJIRR) (2018) 2(1):25-30

Link to this article: <u>http://www.injirr.com/article/view/16</u>



Copyright © 2017 Authors.

This is an open access article distributed under the <u>Creative Commons Attribution-NonCommercial-NoDerivatives 4.0 International License</u>, which permits unrestricted use, and sharing of this material in any medium, provided the original work is not modified or used for commercial purposes.

quartz and clay minerals. The principal minerals in clay deposits tend to influence its engineering behavior. Expansive soil or swelling soil is a highly plastic soil that typically contains clay minerals such as montmorillonite that attract and absorb water [3]. Reaction of an expansive soil to changed environmental conditions is to swell or exert large pressures against non-yielding structures; but it may also exhibit a high degree of shrink-swell reversibility with changes in moisture content, leading to deformation and damage to buildings [4]. In the past decades, many studies were done providing help-ful information of expansive soil properties, which may be applicable to engineering practice [5–16].

Early use of clayey materials including high amount of certain clay minerals goes back to pre-historical times. First scientific clay researches were started at early fifties by Robertson and Ward [17], and Winkler [18]. Following the 1970's, works on clay have increased and varied rapidly. Last 40 years, rich countries have achieved enormous progresses in industrial use of clay, particularly in the disposal of domestic and industrial waste, in landfill projects. There is currently growing interest in the more sophisticated and advanced technologies in montmorillonite processing which include their use as impermeable and containment barriers in landfill areas and other environment-related applications [19], surface modifications and development of organo-clays for use as components in organic systems [20], and other utilization.

The basic objectives of this research was to propose possible utilization areas of Oltu clay deposits using chemical, mineralogical and index properties. To achieve this goal, the laboratory tests and field observations were carried out.

# 2. Experimental Study

#### 2.1. Materials

Oltu-Narman Basin is located at 100 km northeast of Erzurum, NE Turkey. Clay deposits are developed in two clasticevaporitic sedimentary sequences formed different time intervals during Late Oligocene-Early Miocene (Figure 1).

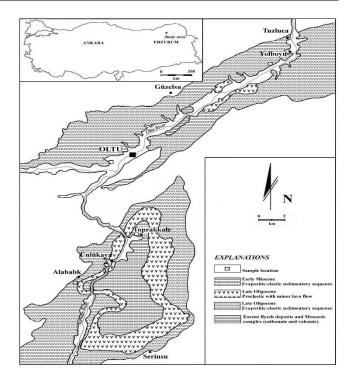


Figure 1 Simplified geological map with samples locations [16].

Oltu clay deposits used in this study are obtained from five different stratigraphical levels at five different locations.

Three locations were selected from Late Oligocene sedimentary sequence named Alabalık Village, western Oltu, and Yolboyu Village, and two locations were selected from Early Miocene sedimentary sequence named Ünlükaya Village and Toprakkale Village. Undisturbed samples were collected by digging investigation pits at depths of 70-80 cm, to exclude cover-highly disturbed by agricultural activity.

#### 2.2. Methods

The chemical compositions were determined by X-ray fluorescence (XRF) using a Philips 1400 spectrometer using methodology of Franzini et al. [21] and Leoni and Saitta [22]. The mineralogical compositions were determined by X-ray powder diffraction (XRPD) using Philips PW 1010/80 diffractometer with graphite-filtered CuKα radiation.

Grain size distributions of samples were carried out accordance with the procedure suggested by ASTM D 421 and ASTM D 422. Standard compaction tests have been made to determine the compaction properties of samples in accordance with the ASTM D 698. Liquid limit and plastic limit tests were conducted in accordance with ASTM D 4318.

The compressive strength was determined from unconfined compressive tests (ASTM D 2166). Odometer tests were performed to obtain pre-consolidation pressure and swelling pressure (ASTM D 2435). The hydraulic conductivity was calculated by fallen-head permeability tests performed in according to the ASTM D 5084.

## 3. Results and Discussion

### 3.1. Chemical and mineralogical properties

Al<sub>2</sub>O<sub>3</sub>, CaO<sub>3</sub>, CaO<sub>3</sub>, Fe<sub>2</sub>O<sub>3</sub>, MgO, SO<sub>3</sub> and SiO<sub>2</sub> compositions of soil samples were determined by XRF analyses. Table 1 shows the results of chemical analysis. CaO<sub>3</sub>, Fe<sub>2</sub>O<sub>3</sub>, and MgO contents of clayey beds are comparatively higher in the Late Oligocene sequence, whereas Al<sub>2</sub>O<sub>3</sub>, CaO<sub>3</sub>, SO<sub>3</sub> and SiO<sub>2</sub> content of clayey beds higher in the Early Miocene sequence.

Lack of correlation between the SiO<sub>2</sub>% and the other major elements, indicating that the SiO<sub>2</sub>% content is mainly related to the abundance of quartz [23]. Increase in content of SiO<sub>2</sub> of clay deposits reflects high quartz content, and that of CaO

reflects calcite content. As mentioned above, quartz and calcite contents in the upper sedimentary sequences are higher than those of the lower sedimentary sequences.

It is observed in examined samples that there is a linear relationship between loss of ignition and CaO content. In other words, the loss of ignition increases with increase in CaO content. High percentage of SiO2, Fe<sub>2</sub>O<sub>3</sub>, Al<sub>2</sub>O<sub>3</sub> and MgO indicates the presence of smectite clay minerals, and therefore, the swelling of the soil samples from Oltu clay deposits are likely to be high.

Sample	Late Oligocene sequence			Early Miocene sequence		
	Alabalık	Western	Yolboyu	Ünlükaya	Toprakkale	
Name	Village	Oltu	Village	Village	Village	
Al <sub>2</sub> O <sub>3</sub>	8.74-13.68	9.87-14.02	9.26-13.35	14.78-19.69	11.31-20.02	
CaO <sub>3</sub> _a	-	27.27-28.98	23.09-27.08	23.75-29.87	23.18-28.21	
CaO <sub>3</sub> _b	-	23.88-29.79	18.74-23.63	22.24-25.01	17.81-25.28	
CaO	10.20-18-50	10.23-12.62	8.26-14.46	7.18-11.93	7.48-16.59	
Fe <sub>2</sub> O <sub>3</sub>	6.40-7.98	5.51-6.21	6.02-7.63	4.91-8.03	4.80-7.04	
MgO	4.17-8.21	3.45-7.59	6.15-7.72	2.38-3.18	2.90-6.42	
$SO_3$	-	0.12-0.27	0.02-0.44	0.01-0.31	0.02-0.54	
SiO <sub>2</sub>	39.58-48.81	39.46-51.04	34.71-47.40	44.27-51.35	36.91-54.67	
LOI	11.85-17.92	11.80-17.92	13.05-19.76	8.32-12.07	9.00-20.04	

The XRPD results are given in Table 2. The XRPD results of whole sample mineralogy indicated that the samples are comprised clay minerals, quartz, calcite, and anortite. Clay minerals are montmorillonite, palygorskite, halloysite, natrolite, and hydrobiotite. As shown in Table 2, the results of types of XRPD analyses consist of clay and none clay minerals. Clay minerals represented by simectite group (montmorillonite, nontronite), kaolinite and serpentine group (halloysite), paligorskite and sepiolite group (paligorskite), and mica group (hydrobiotite). None clay minerals are silicate group (quartz, anortite) and carbonate group (calcite).

Table 2 The distribution of clay and none clay minerals

	Clay minerals						
	Smectite		Kaolinite and serpentine	Paligorskite and sepiolite	Mica		
	gro	up	group	group	group		
	montmorillonite	nontronite	halloysite	palygorskite	hydrobiotite		
			Sample location				
		i	Late Oligocene sequence				
Alabalık Village	Х						
Western Oltu	х	х	х	х	Х		
Yolboyu Village	х		х		Х		
			Early Miocene sequence				
Ünlükaya Village	х						
Toprakkale Village	х						
	None clay minerals						
		Silicates		Carbonate	s		
	quartz		anortite	calcite			
		i	Late Oligocene sequence				
Alabalık Village	Х			Х			
Western Oltu	х			х			
Yolboyu Village	х			х			
-			Early Miocene sequence				
Ünlükaya Village	х		X	х			
Toprakkale Village	Х			Х			

#### 3.2. **Engineering properties**

The results of experimental studies are given in Table 3. The natural moisture content varies from 12 to 17% with an average value of 13.7%.

The porosity values of samples are given in Table 3, which reveals variation from 32 to 39%. The average value of porosity is 35.9%. The void ratio values are 64, 47, and 56.2% for the highest, the lowest, and the average, respectively. The specific gravity and unit weight values change in the interval of 25.8-27.8 kN/m<sup>3</sup> and from 18.3 - 20.4 kN/m<sup>3</sup>, respectively.

The average values are 26.7 kN/m<sup>3</sup> and 19.5 kN/m<sup>3</sup> for specific gravity and unit weight value, respectively. Samples contain 15%-41% clay and 41%-75% silt. Frequently the silt+clay fraction exceeded %98. The liquid limit of samples ranges between 50% and 72%, averaging 64.12% and plastic limit range between 21% and 42%, averaging 30.48%. As shown in the Figure 2, samples from clay deposits have fallen (CH) and (MH) areas on the plasticity chart. According to the USCS (Unified Soil Classification System), all samples are inorganic clays of high plasticity (CH) and highly compressible inorganic silt and organic clays (MH). The highest value of activity recorded was 0.96 the lowest being 2.43 with an average of 1.33. Samples were classified using activity values according to limits suggested by Skempton [24] as normal and active clays. As shown in Figure 3, samples have generally high and very high swelling potential, but only three samples have medium swelling potential.

According to test results, maximum dry unit weight values of samples range between  $13.6 \text{ kN/m}^3$  and  $11.1 \text{ kN/m}^3$ , with the average of  $14.05 \text{ kN/m}^3$  and optimum water content values range between 21% and 42%, average of 24.72% (Table 3).

Table 3 Engineering properties of samples

	Locations of soil samples					
	Late Oligocene sequence				cene sequence	
Properties	Alabalık	Western	Yolboyu	Ünlükaya	Toprakkale Village	
	Village	Oltu	Village	Village		
		Natural field cond	lition			
Water content, %	12-15	13-17	12-14	12-17	12-16	
Unit weight, kN/m3	19.1-20.2	18.6-19.9	19.7-20.4	19.6-19.9	18.3-19.1	
Void ratio, %	54-59	56-64	52-56	47-56	54-61	
Porosity, %	35-37	36-39	32-36	32-36	35-39	
Specific gravity, kN/m3	26.8-27.8	25.9-27.5	26.5-27.4	26.0-27.0	25.8-26.6	
		Grain size				
Gravel (> 2000 µm), %	0-7	0-2	0-2	0-5	0-2	
Sand (2000-75 µm), %	8-29	2-9	7-20	8-29	2-26	
Silt (2-75 µm), %	48-61	57-81	55-68	41-61	55-67	
Clay (<75 μm), %	16-31	19-41	16-28	15-31	17-32	
		Atterberg limi	ts			
Liquid limit, %	61-67	62-72	50-72	58-71	58-68	
Plastic limit, %	25-31	25-36	23-35	25-42	21-38	
Plasticity index, %	25-39	36-40	27-38	23-33	22-41	
	Cl	ay activity and expan	sion degree			
Activity	1.00-2.43	1.00-1.95	0.96-1.90	1.00-1.19	0.97-1.78	
Degree of expansion	high	high-very high	high	medium-high	high	
		Compaction param	neters			
Optimum moisture content, %	25-27	24-26	23-27	23-26	23-26	
Max. dry unit weight, kN/m <sup>3</sup>	13.9-14.6	13.6-14.4	13.7-14.5	13.7-15.1	13.6-14.3	
	U	nconfined compression	ve strength			
Compressive strength, kPa	69.78-97.68	72.63-103.89	80.56-94.67	84.64-101.51	62.35-87.65	
		Permeability				
Compacted permeability (cm/s)	1.65-2.01x10 <sup>-7</sup>	1.35-2.16x10 <sup>-7</sup>	1.54-1.98x10 <sup>-7</sup>	1.99-2.32x10 <sup>-7</sup>	1.70-2.25x10 <sup>-7</sup>	
		Swelling behav	ior			
Swelling pressure, kPa	207	230	239	169	146	
		Consolidation	n			
Consolidation state	over-consolidated	over-consolidated	over-consolidated	over-consolidated	over-consolidated	
Pre-consolidation pressure, kPa	186-223	172-220	175-215	173-216	170-212	
		Soil classificati	on			
USCS	CH-OH or MH	CH-OH or MH	CH-OH or MH	CH-OH or MH	CH-OH or MH-C	

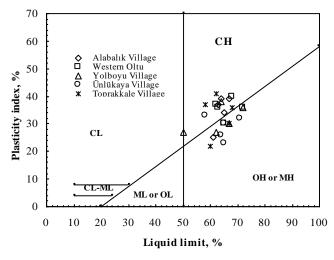


Figure 2 Plasticity chart showing the samples

The unconfined compressive values range from 62.35 to 103.89 kPa, averaging 83.85 kPa. Hydraulic conductivity values of compacted samples ranged from  $2.32 \times 10^{-7}$  cm/s to  $1.35 \times 10^{-7}$  cm/s, averaging  $1.86 \times 10^{-7}$  cm/s. The swelling pressure values ranged from 146 to 239 kPa, averaging 189.2 kPa. According the test results, pre-consolidation pressure values vary between 170 and 223 kPa (Table 3).

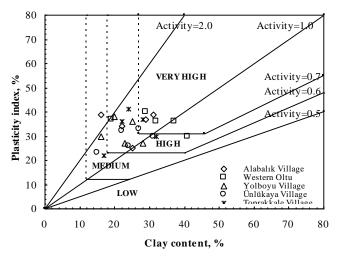


Figure 3 Activity and swelling potential chart proposed by Van der Merve [25].

#### 3.3. Possible utilization

Clay and clayey soils, having a number of utilization, are not desirable to have present in the ground underlying foundations for buildings due to their negative effects on bearing capacity, swelling pressure, and settlement of soils. Clay minerals and clayey raw materials are commonly used in industry and other areas of human activities. The plastic limit and liquid limit of clay deposits were placed on clay workability chart suggested by Bain and Highly [26] which is shown in Figure 4. The results indicated on clay workability chart, scattered by differences in composition of samples. This leads to differences in the plastic behavior of such samples. Because of variations in the plastic behaviors, samples were located at different areas on the clay workability chart. Most samples located in sticky consistency area on clay workability chart, while five of twenty-five samples fall in optimum and acceptable molding areas. Also, it is shown from Figure 4 that some samples have increasing shrinkage

behavior. Grouping of points (representing consistency) around sticky character in the chart proves the preferable use of clayey deposits in solution of the geo-environmental problems.

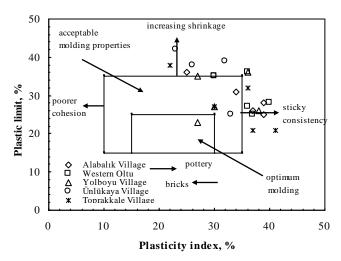


Figure 4 Clay workability chart, (after Bain and Highly [26]) for samples

Clay deposits are commonly used as containment barriers in landfills and other environmentally-related applications and other utilizations [19, 27]. Compacted clay liner materials are generally, required to have a hydraulic conductivity of  $k \le 10^{-7}$  cm/sn, weight passing sieve number 200≥39 to 50 percent, plasticity index (in accordance with ASTM 4318) ≥7 to 10 percent, gravel ≤20 to 50 percent, and maximum particle size 20 to 50 [28, 29]. Clay deposits have suitable properties for using as clay liner in landfill areas according to results of laboratory tests.

According to classification suggested by Konta [27], Oltu clay deposits content of smectites, kaolinite and serpantinite, paligorskite and sepiolite, and mica group clay minerals. These clay deposits can be utilized in clay industries due to clay mineralogy. Smectite group clay minerals are used acid-activated smectites for oil balancing and other uses [30, 31] and as containment barriers in landfills and other environmentally-related applications [19] and other utilizations [27]. Some industrial areas are suitable for use of kaolinite and serpentine clay group such as the ceramics and related refractory [30]. Paligorskite and sepiolite group clay minerals are utilized in drilling applications [27, 30, 32, 33]. Mica group clay materials are suitable for manufacture of kiln wares [18, 34, 35] and in red or firing pottery products [36, 37].

# 4. Conclusions

Although clay deposits include of smectites, kaolinite and serpantinite, paligorskite and sepiolite, and mica group clay minerals, the most common clay mineral is montmorillonite. Results provide an indication for the potential expansion and suggest high to very high degree of expansion. From the values of hydraulic conductivity, it can be seen that clayey deposits are impermeable or/and low permeable with the average value of 1.86x10<sup>-7</sup> cm/s. The results, indicated on clay workability chart, scatter reflecting differences in composition of samples. Most of samples located in sticky consistency area on clay workability chart, while some samples fallen in optimum and acceptable molding areas. Oltu clay

deposits can be used as impermeable materials for barriers in geotechnical applications and liners in landfill areas. These clay deposits can be utilized in clay industries depending on clay mineral content such as montmorillonite, palygorskite, halloysite, natrolite, and hydrobiotite.

# References

- Ronow AB. Obshichie tendentsii v evolyutsii sostava zemnoj kory, okeana i atmosfery [String trends in the evolution of the composition of the earth's crust, the ocean and the atmosphere]. *Geokhimiya* (1964) 8:715–743.
- [2] Konta J, Kühnel RA. Integrated exploration of clay deposits: Some changes of strategy. *Applied Clay Science* (1997) **11**(5-6):273–283. doi:10.1016/S0169-1317(96)00027-0.
- [3] Shi B, Jiang H, Liu Z, Fang HY. Engineering geological characteristics of expansive soils in China. *Engineering Geology* (2002) 67:63– 71.
- [4] Mitchell JK. Fundamentals of soil behavior. New York, N.Y.: J. Wiley and Sons (1993). xiii, 437.
- [5] Liao SW. Expansive Soil and Railway Engineering. Beijing: Chinese Railway Publishing Press (1984). 374 p.
- [6] Chen FH. Foundations on expansive soils. Amsterdam: Elsevier (1988). XXII, 463.
- [7] Li SL, Qin SJ, Bo ZZ, Shi B. Studies on the Engineering Geology of Expansive Soils in Chana. Nanjing: Jiangsu Science and Technology Publishing House (1992). 212 p.
- [8] Abduljauwad SN. Study on the performance of calcareous expansive clay. Bulletin of the Association of Engineering Geologists (1993) 30(4):481–498.
- Abduljauwad SN, Al-Sulaimani GJ. Determination of swell potential of Al-Qalif clay. *Geotechnical Testing Journal of ASTM* (1993) 16(4):469–484.
- [10] Li S, Du Y. On the swelling-shrinkage properties and mechanisms of compacted expansive soil. In: *Proceeding of 30th International Geological Congress.* China. p. 253–259.
- [11] Bonner C, Shakoor A. Prediction of the swelling potential of a bentonitic clay from initial water content and dry density values. In: *Proceedings of 8th International IAEG Congress*. Vancouver, Canada. p. 925–935.
- [12] Al-Rawas AA. The factors controlling the expansive nature of the soil and rock of northern Oman. *Engineering Geology* (1999) 53:327–350.
- [13] Kalkan E. Oltu (Erzurum) killerinin bariyer olarak kullanımında geoteknik özelliklerinin iyileştirilmesi [Improvement of geotechnical properties of Oltu (Erzurum) clay used as barrier]. PhD Thesis. Ataturk University. Erzurum.
- [14] Erguler ZA, Ulusay R. A simple test and predictive models for assessing swell potential of Ankara (Turkey) Clay. *Engineering Geol*ogy (2002) 67:331–352.
- [15] Kalkan E, Akbulut S. The positive effects of silica fume on the permeability, swelling pressure and compressive strength of natural clay liners. *Engineering Geology* (2004) **73**(1-2):145–156. doi:10.1016/j.enggeo.2004.01.001.
- [16] Kalkan E, Bayraktutan MS. Geotechnical evaluation of Turkish clay deposits: a case study in Northern Turkey. *Environmental Geology* (2008) 55(5):937–950.
- [17] Robertson RH, Ward RM. Assay of pharmaceutical clays. Journal of Pharmacy and Pharmacology (1951) 3:27–31.
- [18] Winkler HGF. Bedeuting der Korngrössenverteilung und des Mineral-bestandes von Tonen für die Hertellung grobkeramischer Erxeugnisse [Importance of grain size distribution and mineral content of clays for the production of heavy clay products]. *Berichte der Deutschen Keramischen Gesellschaft* (1954):31–33.
- [19] Keith KS, Murray HH. Clay liners and barriers. In: Carr DD, editor. *Industrial Minerals and Rocks*. Littleton, CO: Soc. Mining, Metallurgy, Explor. (1994). p. 249–255.
- [20] Goodman R. Surface Modifications of Mineral Fillers. Industrial Minerals (1995):49–55.
- [21] Franzini M, Leoni L, Saitta M. Revisione di una metodologia analitica per fluorescenza-X basata sula correzione completa delgi effeti di matrice [Review of an X-fluorescence analytical methodology based on the complete correction of matrix effects]. *Rendiconti della Societa Italiana di Mineralogia e Petrologia* (1975) **31**:365–378.

- [22] Leoni L, Siatta M. X-ray fluorescence analysis of 29 trace elements in rock and mineral standards. *Rendiconti della Societa Italiana di Mineralogia e Petrologia* (1975) **32**:479–510.
- [23] Bianchini G, Laviano R, Lovo S, Vaccaro C. Chemical-mineralogical characterization of clay sediment around Ferrara (Italy): a tool for an environmental analysis. *Applied Clay Science* (2002) 21:165– 176.
- [24] Skempton AW. The colloidal activity of clays. In: Proceedings 3rd International Conference on Soil Mechanics and Foundation Engineering. Switzerland.
- [25] Van der Merve, D. H. The prediction of heaven from the plasticity index and the percentage clay fraction. *The Civil Engineer (South African Institution of Civil Engineers)* (1964) 6:103–107.
- [26] Bain JA, Highly DE. Regional appraisal of clay resources challenge to the clay mineralogist. In: Mortland MM, Faxmer VC, editors. *Proceedings International Clay Conference*. Amsterdam: Elsevier. p. 437–446.
- [27] Konta J'i. Clay and man: clay raw materials in the service of man. Applied Clay Science (1995) 10(4):275–335. doi:10.1016/0169-1317(95)00029-4.
- [28] Daniel DE. Case histories of compacted clay liners and covers for waste disposal facilities. In: Prakash S, editor. *Proceeding of the 3rd International Conference on Case Histories in Geotechnical Engineering*. St. Louis, Missouri, US. p. 1407–1425.
- [29] Sharma HD, Lewis SP. Waste containment systems, waste stabilization, and landfills: Design and evaluation. New York: J. Wiley (1994). xv, 585.
- [30] Harvey CC, Murray HH. Industrial clays in the 21st century: A perspective of exploration, technology and utilization. *Applied Clay Science* (1997) 11(5-6):285–310. doi:10.1016/S0169-1317(96)00028-2.
- [31] Taylor DR, Jenkins DB. Acid activated clay. Preprint No: 86-365, for presentation at the SME Fall Meet., St. Louis, MO. Society of Mining Engineering (1986).
- [32] Clarke GM. Special clays. Industrial Minerals (1985) 215:25-51.
- [33] Russel A. Special clays. Industrial Minerals (1991) 185:49–59.
- [34] Kreimeyer R. Some notes on the firing color of clay bricks. Applied Clay Science (1987) 2:175–183.
- [35] Dunham AC. Developments in industrial mineralogy: I. The mineralogy of brick-making. *Proceedings of the Yorkshire Geological Society* (1992) **49**(2):95–104. doi:10.1144/pygs.49.2.95.
- [36] Munoz de La Nava, P., Navarro Gascon JV, Perez Cuadra P, Garcia Romaro E. Arcillas industriales en Aragon [Industrial clays in Aragon]. Boletín Geológico y Minero 101:135–152.
- [37] Dell' Anna L, Laviano R. Mineralogical and chemical classification of Pleistocene clays from the Lucanian basin (southern Italy) for the use in the Italian tile industry. *Applied Clay Science* (1991) 6:233– 243.